
Evaluation and Appraisal Report 2010





Presentation Overview

- Introduction
- What is the Comprehensive Plan?
- What is an EAR?
- What is a Major Issue?
- Possible Major Issues
- Public Discussion
- EAR Process Timeline



What is the Comprehensive Plan?



Elements of the CDMP


- Land Use
- Transportation
- Housing
- Conservation, Aquifer Recharge and Drainage
- Water, Sewer and Solid Waste
- Recreation and Open Space

- Coastal Management
- Intergovernmental Coordination
- Capital Improvements
- **Educational Flement**
- **Economic Element**

Purpose of the CDMP

Establishes Goals, Policies and Objectives addressing:

- •I and use & urban form
- Natural resources conservation and use
- Public services and facilities



Transportation Element

GOAL

DEVELOP AND MAINTAIN AN INTEGRATED MULTIMODAL TRANSPORTATION SYSTEM IN MIAMI-DADE COUNTY TO MOVE PEOPLE AND GOODS IN A MANNER CONSISTENT WITH OVERALL COUNTYWIDE LAND USE AND ENVIRONMENTAL PROTECTION GOALS.

Objective TE-2

In furtherance of pedestrianism as a mode of transportation encouraged in the planned urban area, by 2008 Miami-Dade County shall enhance its transportation plans, programs and development regulations as necessary to accommodate the safe and convenient movement of pedestrians and nonmotorized vehicles, in addition to automobiles and other motorized vehicles.

Policy TE-2B. By 2008, the County shall develop a comprehensive countywide greenways network providing continuous corridors for travel by pedestrians and non-motorized vehicles incorporating elements of the adopted South Dade Greenway Network Master Plan and the North Dade Greenways Plan.



What is an Evaluation and Appraisal Report (EAR)?

- Evaluation of the Comprehensive Plan every 7 years
- An assessment of progress
- Identifies changes
 - Successes and failures
 - Conditions that affect the community
 - Statute and Growth Management policies
- Provides assessment of major issues



Identification of Major Issues

What is a Major Issue?

- It is an <u>impediment</u> that prevents a community from getting to where it wants to be in the future.
- It is a problem that needs to be overcome before a community's vision can be achieved.
- It can be a current <u>controversy</u> that is being widely discussed within the community

What is not a Major Issue

- Localized/neighborhood problems
- Topics that can be included into an evaluation of a single element and may require little policy change.





Possible Major Issues

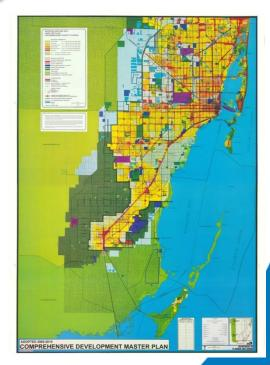


Where and how do we grow?



- How do we balance our need to grow with the need to preserve our agricultural and natural resources?
- Will we need to expand the Urban Development Boundary (UDB)?
- How do we encourage redevelopment?
- Where will the growth occur? Will this growth be sustainable?

- Miami-Dade County's population is projected to grow to over 3.2 million by 2030
- By 2018 the supply of vacant land within UDB available for residential growth is projected to be depleted (This does not account for redevelopment potential)
- 52,000 acres of agricultural land are needed to maintain a viable agricultural industry: 57,000 acres remain outside the UDB.





How will we get around?







- How do we create a transportation system that efficiently gets people from home to work and play?
- How do we design communities to encourage pedestrian and transit use?
- How do we reduce transportation related greenhouse gas emissions?

- The number of automobiles are projected to increase by 48% by 2030
- The number person trips are projected to increase by 40% by 2030









Where will we work and live?

Delivering Excellence Every Day











- How will we accommodate the housing and employment needs of new residents?
- How do we deal with foreclosures and declining housing values, while addressing the continued need for affordable housing?
- How do we attract industries with higher paying jobs and where do we locate these industries?

- Population is projected to grow by 700,000 people by 2030
- 250,000 new housing units will be needed accommodate the projected population

Can our infrastructure accommodate growth?







- •Can our infrastructure and public services accommodate projected growth?
- Is there adequate infrastructure in the areas where we want to encourage development?
- As available land becomes more limited, where do we locate new facilities?
- How will we pay for future infrastructure improvements and on-going maintenance with limited resources?
- •Does the County's capital improvement plan reflect the goals of the CDMP?

- Wastewater discharge into the Atlantic Ocean must be eliminated by 2025
- Need additional landfill and solid waste disposal capacity
- Resources for ongoing maintenance of existing infrastructure (roads, parks, greenways) are not adequate to accommodate future growth





How will climate change affect us?

How do we plan for the possible impacts of climate change?

- Sea level is projected to rise as much as five feet by the end of the century
- Miami is ranked 1st in the world for assets most likely to be exposed to coastal flooding by 2070--with a projected cost of \$3.5 trillion.
- Miami is ranked 9th in the world for population most likely to be exposed to coastal flooding by 2070.













Town Hall Meeting

Agenda

Introduction — 6:00 to 6:30 p.m.

Public Input on Issues – 6:30 to 8:00 p.m.

Conclusion — 8:00 to 8:30 p.m.





Thank you for participating!

Ground Rules

- •Visit different stations. Staff will be available to answer questions
- •Add your "Major Issue" to the suggested list provided by Staff
- •Focus on "Major Issues"
- •Comment sheets/handouts are available for other concerns that are not "Major Issues." Please provide Comment sheets/handouts to staff.

What is a Major Issue?

- •It is an <u>impediment</u> that prevents a community from getting to where it wants to be in the future.
- It is a <u>problem</u> that needs to be overcome before a community's vision can be achieved.
- It can be a current <u>controversy</u> that is being widely discussed within the community



EAR Process and Timeline

Delivering Excellence Every Day

Deadline for Adoption: Nov. 1st, 2010

Tentative Timeline	EAR PROCESS
July 2009 to February 2010	Meetings with County Agencies
August to September 2009	2. Public Workshops to identify Issues
October 2009	3. Scoping Meeting with State, Regional & Local Agencies
November 2009	4. Letter of Understanding to DCA with final list of Issues
May 2010	5. Publish proposed EAR
July 2010	6. PAB Public hearing to review proposed EAR
Before August 1, 2010	7. Transmit proposed EAR to BCC and DCA for optional review
September 2010	8. DCA Review (30 days)
October 2010	9. BCC Public hearing to adopt the EAR
Late Oct 2010	10. Transmit Adopted EAR to DCA
Late December 2010	11. DCA provides preliminary sufficiency determination
Late January 2011	12. DCA issues final sufficiency determination
18 months from EAR Sufficiency	13. EAR Based Amendments