The Strategic Miami Area Rapid Transit "SMART" Plan

2017/18 Transportation Summit

Aileen Bouclé, AICP Executive Director



Milestone: "Transit as Highest Priority" February 18, 2016

RESOLUTION ESTABLISHING A POLICY OF THIS BOARD TO SET AS HIGHEST PRIORITY THE ADVANCEMENT OF **RAPID TRANSIT CORRIDOR PROJECTS MIAMI-DADE COUNTY:** AND IN DIRECTING THE TPO **EXECUTIVE** DIRECTOR OR DESIGNEE TO AMEND THE 2040 LONG RANGE TRANSPORTATION PLAN TO INCLUDE SAID POLICY

TPO GOVERNING BOARD HEREBY ESTABLISHES A POLICY SET HIGHEST PRIORITY FOR THIS **COMMUNITY THE ADVANCEMENT** RAPID TRANSIT CORRIDOR TRANSIT SUPPORTIVE PROJECTS IN MIAMI-DADE COUNTY

MPO RESOLUTION #06-16

RESOLUTION ESTABLISHING A POLICY OF THIS BOARD TO SET AS HIGHEST PRIORITY THE ADVANCEMENT OF RAPID TRANSIT CORRIDOR PROJECTS IN MIAMI-DADE COUNTY; AND DIRECTING THE MPO EXECUTIVE DIRECTOR OR DESIGNEE TO AMEND THE 2040 LONG RANGE TRANSPORTATION PLAN TO INCLUDE SAID POLICY

WHEREAS, Title 23 US Code designates and provides the MPO as the lead agency with the authority to carry out the transportation planning process within Miami-Dade County; and

WHEREAS, the Miami-Dade 2040 Long Range Transportation Plan Update (LRTP) as approved on October 23, 2014, reflects all of the federal MAP-21 National Goals and the 2060 Florida Transportation Plan (FTP) goals. Furthermore, the LRTP addresses all federal, state, regional and local requirements; and

WHEREAS, the MPO Governing Board Chair has emphasized a renewed sense of urgency to improve transit mobility options with the creation of the Transit Solutions Committee and the Fiscal Priorities Committee; and

WHEREAS, the Transit Solutions Committee and the Fiscal Priorities Committee are responsible for identifying immediate opportunities to advance and prioritize funding for mass transit services; and

WHEREAS, this body is responsible for conducting the transportation planning process in Miami-Dade County and recognizes that Rapid Transit Corridor Projects are highest priority and should be advanced in order to provide a comprehensive mobility network that increases regional mobility, reduces congestion, and considers the transportation needs of all residents within the County,

NOW, THEREFORE, BE IT RESOLVED BY THE GOVERNING BOARD OF THE METROPOLITAN PLANNING ORGANIZATION FOR THE MIAMI URBANIZED AREA, that the MPO Governing Board hereby establishes a policy to set as highest priority for this community the advancement of Rapid Transit Corridor and transit supportive projects in Miami-Dade County; and directing the MPO Executive Director or designee to amend the 2040 Long Range Transportation Plan to include said policy, providing no currently funded projects are negatively impacted.

The adoption of the foregoing resolution was sponsored by Vice Chairman Francis Suarez and moved by Vice Chairman Francis Suarez. The motion was seconded by Board Member Rebeca Sosa, and upon being put to a vote, the vote was as follows:

-Ave

Chairman Jean Monestime - Ave Vice Chairman Francis Suarez -Ave

Board Member Bruno A. Barreiro	
Board Member Esteban Bovo, Jr	
Board Member Jose "Pepe" Diaz	
Board Member Audrey M. Edmonson	
Board Member Maurice Ferre	
Board Member Oliver Gilbert, III	
Board Member Perla Tabares Hantman	
Board Member Carlos Hernandez	
Board Member Sally A. Heyman	
Board Member Barbara J. Jordan	

-Absent	Board Member Smith Joseph	-Absent
-Aye	Board Member Philip Levine	-Absent
-Aye	Board Member Daniella Levine Cava	-Aye
-Aye	Board Member Dennis C. Moss	-Ave
-Aye	Board Member Jeff Porter	-Aye
-Aye	Board Member Rebeca Sosa	-Aye
-Aye	Board Member Javier D. Souto	-Ave
-Absent	Board Member Xavier L. Suarez	-Aye
-Absent	Board Member Juan C. Zapata	-Absent
Arre		

The Chairperson thereupon declared the resolution duly passed and approved this 18th day of February, 2016.



Milestone: SMART Plan Adopted April 21, 2016

RESOLUTION ENDORSING THE **STRATEGIC** RAPID MIAMI AREA TRANSIT (SMART) **PLAN** AND DIRECTING THE TPO EXECUTIVE DIRECTOR TO WORK WITH THE **METROPOLITAN** PLANNING ORGANIZATION FISCAL PRIORITIES COMMITTEE TO DETERMINE THE COSTS AND POTENTIAL SOURCES OF FUNDING FOR PROJECT DEVELOPMENT AND ENVIRONMENT STUDY FOR SAID PROJECTS

THE TPO EXECUTIVE DIRECTOR IS FURTHER DIRECTED TO TAKE ALL NECESSARY STEPS TO IMPLEMENT THE ATTACHED SMART PLAN.

MPO RESOLUTION #26-16

RESOLUTION ENDORSING THE STRATEGIC MIAMI AREA RAPID TRANSIT (SMART) PLAN AND DIRECTING THE MPO EXECUTIVE DIRECTOR TO WORK WITH THE METROPOLITAN PLANNING ORGANIZATION FISCAL PRIORITIES COMMITTEE TO DETERMINE THE COSTS AND POTENTIAL SOURCES OF FUNDING FOR PROJECT DEVELOPMENT AND ENVIRONMENT STUDY FOR SAID PROJECTS

WHEREAS, in 2002, the electors of Miami-Dade County approved the imposition of a one-half percent surtax with the purpose of improving, among other things, mass transit within the County through the People's Transportation Plan; and

WHEREAS, the People's Transportation Plan included eight rapid transit corridors located throughout Miami-Dade County; and

WHEREAS, on February 16, 2016, the MPO Governing Board unanimously approved a policy to set as highest priority for this community the advancement of Rapid Transit Corridors and transit supportive projects in Miami-Dade County; and

WHEREAS, the Metropolitan Planning Organization Transit Solutions Committee has, over the past several months, received and considered input from transportation partner agencies, elected officials, and the public at large; and

WHEREAS, the Metropolitan Planning Organization Transit Solutions Committee has reviewed the proposed Strategic Miami Area Rapid Transit (SMART) Plan and has forwarded the proposal with a favorable recommendation; and

WHEREAS, the Metropolitan Planning Organization remains committed to the development of these rapid transit corridors,

NOW, THEREFORE, BE IT RESOLVED BY THE GOVERNING BOARD OF THE METROPOLITAN PLANNING ORGANIZATION FOR THE MIAMI URBANIZED AREA, that the attached Strategic Miami Area Rapid Transit (SMART) Plan is hereby endorsed. The Governing Board of the Metropolitan Planning Organization hereby directs the MPO Executive Director to work with the Fiscal Priorities Committee to determine the costs and potential sources of funding for Project Development and Environment Study for said projects. The MPO Executive Director is further directed to take all necessary steps to implement the attached SMART Plan.



Milestone: TPO Program Priorities June 22, 2017

TPO Federal SU Funds Prioritized:

- \$75M between FY 2020 to FY 2022
- \$30M/Year FY 2023 to FY 2053 (30 years)
- State Funding Request for Bus Express Rapid Transit (BERT) Environmental Phase

ш		DESCRIPTION	ALLOC	ATIONS
#	PROJECT NAME		PREVIOUS YEARS	FY 2023
1	SMART Plan Priority I Program of Projects	 Federal Urban Fund allocation for SMART Plan as follows: Flex: Federal SU/SA to Federal Transit Administration for Miami-Dade Transit federal eligible capital projects Pledge: Miami-Dade County to allocate equivalent funding commitment from the People's Transportation Plan (PTP) to be allocated for qualifying local match per year (Pro Forma) Match: FDOT New Start/Small Starts state fund match 	 FY 2020: \$17,122,918 FY 2021: \$24,733,336 FY 2022: \$32,814,766 FDOT New Start/Small Starts State Fund Match: FY 2020: \$17,122,918 FY 2021: \$24,733,336 FY 2022: \$32,814,766 	 FY 2023: \$30,000,000 FDOT New Start/Small Starts State Fund Match FY 2023: \$30,000,000 Recurring annual allocation starting FY 2023 through FY 2053
2	SMART Plan Bus Express Rapid Transit (BERT) Network	 Flagler Corridor S. Miami-Dade Express N.W. Miami-Dade Express S.W. Miami-Dade Express Florida Turnpike Express Beach Express 	 Flagler Express PD&E underway under FDOT lead Rest of the BERT Routes under development by DTPW State and Local Funding No Federal funds 	 No Federal funds Request State funds to support the PD&Es in the amount of \$2,000,000 in FY 2018



Population + Employment

Why is the SMART Plan so critical?

The SMART Plan includes rapid transit corridors and express bus routes to increase connectivity for approximately 77% of Miami-Dade County residents that travel outside their residential district for employment in other areas of the County.

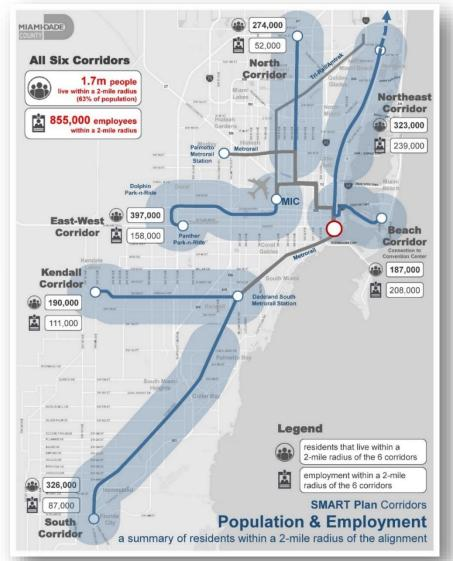


Total population and employment within a 2-mile radius of all six corridors:

63% of the County's population

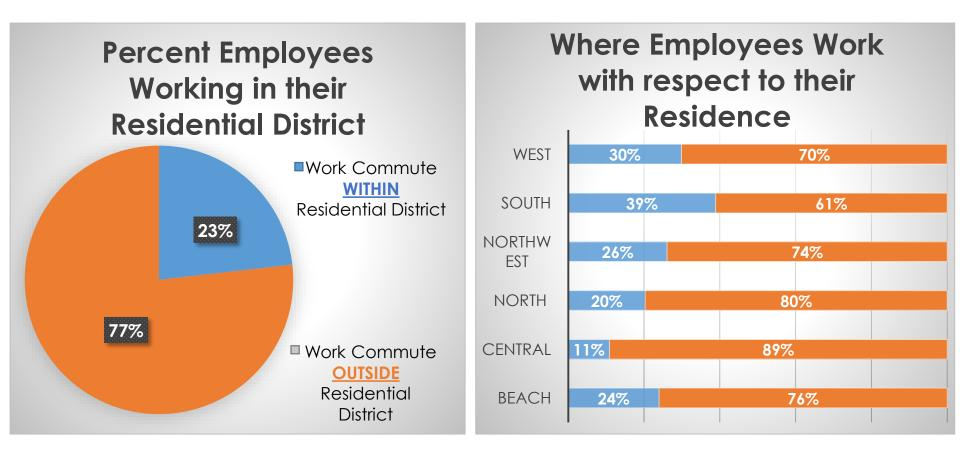
(1.7 million residents) live within 2-mile radius of the corridors

855,000 employees are located within 2-mile radius of the corridors





Where Employees Work with respect to their Residence



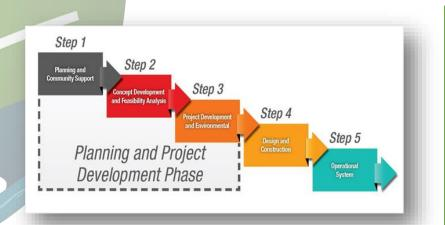


Simultaneous Outreach Activities

Land Use Scenario & Visioning Planning Charrettes Complements the PD&E process by providing the vision for the

development of a transit supportive Land Use Scenario Plan for each of the six SMART Plan corridors.





Project Development and Environment (PD&E) Studies Workshops

Evaluating the implementation of a cost-effective, premium transit system with a focus on providing improvements through an evaluation of transit options – mode, alignment, station stop locations, etc.



Lead & Partner Agencies



CORRIDORS LISTED IN ALPHABETICAL ORDER	FROM	то	LEAD AGENCY	
Beach Corridor	Midtown Miami	Miami Beach Convention Center	DTPW	
East-West Corridor	Miami Intermodal Center	Florida International University	DTPW/MDX	
Kendall Corridor	Dadeland area Metrorail Stations	Krome Avenue	FDOT District 6	
North Corridor	Dr. Martin L. King, Jr. Metrorail Station	NW 215 th Street	FDOT District 6	
Northeast Corridor	Downtown Miami	City of Aventura	FDOT District 6 &	
South Dade Transitway	Dadeland South Metrorail Station	SW 344 th Street Transit Terminal (Florida City)	DTPW	
BUS EXPRESS RAPID TRANSIT (BERT) COMPLIMENTARY NETWORK BERTS LISTED IN ALPHABETICAL ORDER				
Beach Express	 North – Miami Beach Convention Center to Golden Glades via I-95 Central – Miami Beach Convention Center to Civic Center via Julia Tuttle Causeway South – Miami Beach Convention Center to Downtown Miami via MacArthur Causeway 			
Flagler Corridor	Downtown Miami to West Dade via Flagler Street			
Florida's Turnpike Express	 North – Dolphin Station to North Miami-Dade via the HEFT South – Dolphin Station to SW 344th Street via the HEFT 			
Northwest Miami-Dade Express	Palmetto Metrorail Station to Miami Gardens Drive Park-n-Ride via Palmetto Expressway and I-75			
South Miami-Dade Express	Dadeland North Metrorail Station to southern Miami-Dade County via SR-878, SR-874, and Florida's Turnpike			
Southwest Miami-Dade Express	Dadeland North Metrorail Station to Miami Executive Airport via SR-878 and SR-874			

DTPW - Miami-Dade Department of Transportation & Public Works

FDOT – Florida Department of Transportation

MDX – Miami-Dade Expressway Authority



Maximize Funding

- Advance a Comprehensive Unified Vision
- Consensus of Stakeholders, Public & Elected Officials
- Maximize Funding Opportunities
- ✓ Maximize Partnerships
- ✓ Move to Implementation...





SMART Plan Resolutions of Support







AILEEN BOUCLÉ, EXECUTIVE DIRECTOR

www.miamidadetpo.org

🕑 #MiamiSMARTPlan

