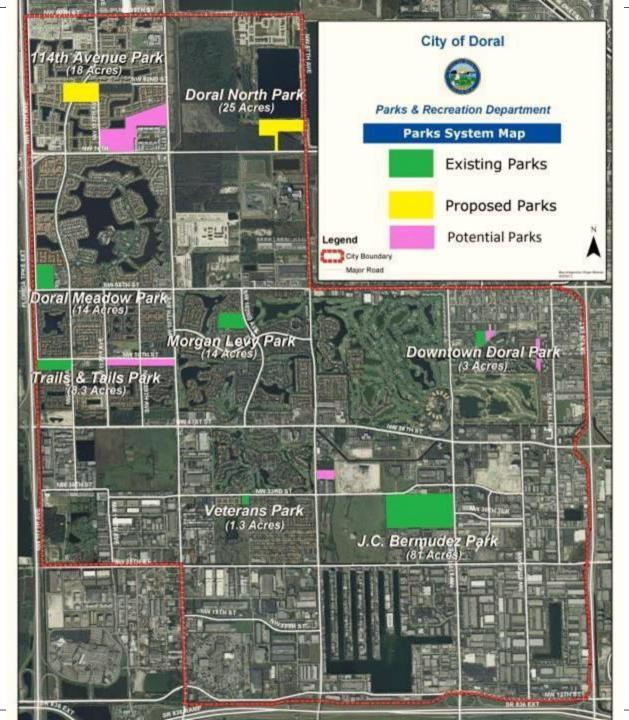




CIAB Meeting

Barbara Hernandez, Parks & Recreation Director

Parks System Map



NW 114th Avenue Park

Located on 114th Avenue between 80th street and 82nd street NW 114th Avenue Park will cover about 18 acres



NW 114th Avenue Park



RED: 1 mile service area

History of NW 114th Avenue Park

- NW 114th Avenue Park is conceived as a place in which the community can gather to enjoy sports, cultural arts, and nature in a safe environment that is representative of the beautiful City of Doral
- Land was purchased by the City of Doral.
- Final land purchase for park occurred in late 2010.





NW 114th Avenue Park:

 On February 19th Wannemacher Jensen Architects was selected as the top shortlisted firm for RFQ #2013-29 for the Engineering Services and Related Disciplines for NW 114th Ave Park.

NW 114th Avenue Park: Potential Grants

- I. 2014 2015 Florida Recreation Development Assistance Program (FRDAP) – Pending Response
- I. 2014 2015 Cultural Facilities Grant Pending Response

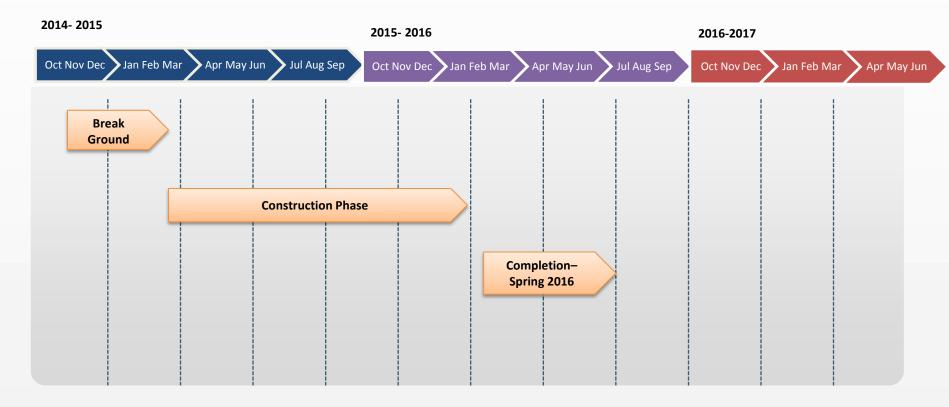




NW 114th Avenue Park **Current Conceptual** NW 62ND ST 45 TOTAL PURKING SPACES TENNIS DROP-OFF EE. **F**F EE. FF CONCESSION/ BEACH VOLLEVEALL SPLASH OUTFIELD NETTING SOCCER SOCCER /FOOTBALL SOFTBALL/ BASEBALL CIVIC LAWN GLORIETA CITY HALL CIVIC LAWN OUTLINE Architects, Inc.

PROPOSED PROJECTS PARKS & RECREATION DEPARTMENT

NW 114th Avenue Park





Doral North Park

Doral North Park will cover about 25 acres



Doral North Park

RED:

1 mile service area





History of Doral North Park

- Parkland acquired in two phases: 2007 (East) and 2009 (West)
 - Land was purchased by the City from Atlas I, II, and III. Now under ownership of Doral Commons.
 - City entered into a Settlement Agreement (June 2006)
- Florida Communities Trust Florida Forever Program (2009)
 - Purchase west parcel (15 acres)
 - \$3,613,420 (40% reimbursement)
 - Certain amenities and activities must be built/completed on-site
 - Completion of Management Plan requirements pending



Doral North Park: Future





AGREEMENT

- Drainage Easement and Mining Agreement with
 Doral Commons (2012) Resolution No. 12-130
 - 12 acres lake and wetland
 - Doral Commons to provide fill material derived

from lake for park. Cost will be split between City and Developer

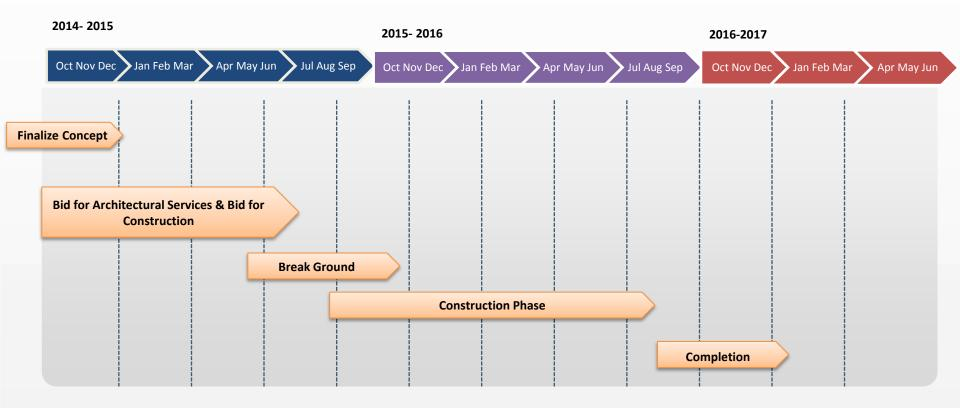
<u>GRANT</u>

- Land and Water Conservation Fund Grant (FY 2013
 - 2014)
 - o \$200,000 (50-50 match)
 - $\circ~$ Must be completed by 2017
 - Agreement stipulates certain amenities within park

Doral North Park: Current Conceptual




Doral North Park










CIAB MEETING RITA CARBONELL, TRANSPORTATION ENGINEER

www.cityofdoral.com



Doral Trolley



- Launched on February 1, 2008, with one vehicle to provide an alternative transportation method which would also contribute to reduce traffic congestion and reduce green house gases.
 - Since then, we have expanded to three routes with five vehicles.





Trolley Routes



Route 1 (Blue)

- Circulates around most of the City and provides connectivity to major destinations
- Serviced by 3 trolleys

Route 2 (Yellow)

- Provides service between the employment areas and the Palmetto Metrorail Station
- Serviced by 1 trolley

Route 3 (Green)

- Provides service between the residential areas and the Palmetto Metrorail Station
- Serviced by 1 trolley





Trolley Fleet



8 Trolleys

- 7 Biodiesel
- 1 Gasoline


Equipped with:

- GPS
- APC
- Safety cameras
- Wheelchair Lifts
- 2 handicap accessible seating
- LED destination signs* Annunciators*
- Bike Racks*
- Wi-Fi**

*Pending on some trolleys **Pending







For next Trolley call: (305) 593-6710

Route #1: Stop #1001

www.cityofdoral.com

www.cityotdoral.com

Route #1: Stop #1001

Trolley Stops

Do you want to know how long until the next trolley arrives? Dial 305.593.6710 Follow the prompt and enter the STOP number and you will be informed approximately when the Doral Trolley will arrive at your stop.







New Bus Shelters

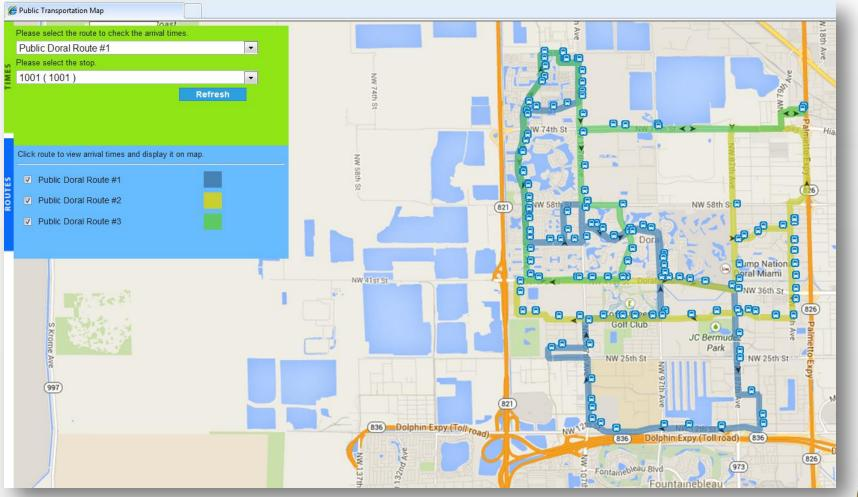








Online Real-Time Trolley Tracker







Trolley Ridership

Fiscal Year	Trolley Ridership
Feb 2008 – Sept 2008	41,634
Oct 2008 – Sept 2009	70,730
Oct 2009 – Sept 2010	99,220
Oct 2010 – Sept 2011	185,755
Oct 2011– Sept 2012	282,194
Oct 2012 – Sept 2013	312,862





Cost Per Rider

