# Existing Bus Network (Miami Beach)

The route maps include the following information:

- Key Destinations: list of places/connections served by the respective transit route
- Frequency: buses per hour, listed by peak and off peak and on weekdays and weekend days
- Span of Service\*: time period of operation on weekdays and weekend days
- Notes\*: relationship of existing routes to proposed Better Bus routes

\*Existing frequencies and spans of service reflect pre-COVID service as of November 2019

Route 79 – 79 St Max: Mia Beach-Northside Key Destinations: Northside Metrorail station, to 73 St & Collins Ave on Miami Beach.

	Weekdays	Weekends
Peak Frequency	24	No Service
Off Peak Frequency	No Service	NO SEIVICE
Span of Service	5:45 AM to 8:54 AM 3:30 PM to 6:56 PM	No Service

JANN AVE NE 143RD ST NE 141ST ST NW 143RD ST NE 137TH ST OPA LOCKA BLVD W NE 135TH ST NW 135TH ST NW 127TH ST NE 125TH ST NW 125TH ST NE 123RD ST NE 121ST ST 96TH S NW 119TH ST NE 103RD ST NW 103RD ST NE 96TH ST NW 95TH ST LITTLE RIVER DR NE 87TH S NW 87TH ST NW 81ST ST IE 70TH NW 79TH 63RD ST NE 71ST ST NW 71ST ST NW 62ND ST E 9TH ST 95 NE 54TH ST NW 54TH ST W 47TH ST NW 46TH ST 112 195 NE 36TH NW 36TH ST Legend Route 79 NW 29TH ST NW 28TH ST Other Existing Routes NW 20TH S Feet 5,750 11,500 VENETIAN CSWY 0 NW 17TH S

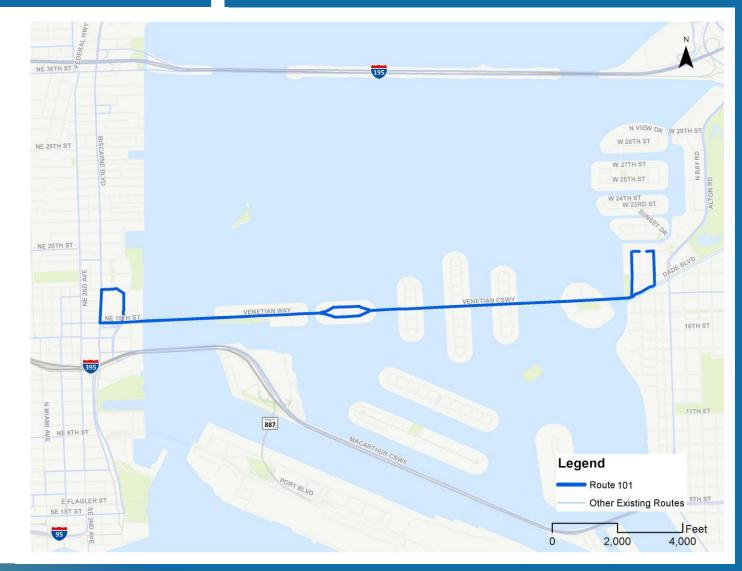
## Note: Discontinued. Areas served by existing Route 79 Max will be served by Better Bus Route 79.

<u>Route 101 – A-via Venetian Causeway</u>

Key Destinations: Miami Beach, Adrienne Arsht Center Metromover station / Omni Metrobus terminal.

	Weekdays	Weekends
Peak Frequency	30	30
Off Peak Frequency	No service	50
Span of Service	7:00 AM to 9:47 PM; 2:00 PM to 7:07 PM	7:00 AM to 9:47 PM; 2:00 PM to 7:07 PM

Note: Renamed to Better Bus Route 15.

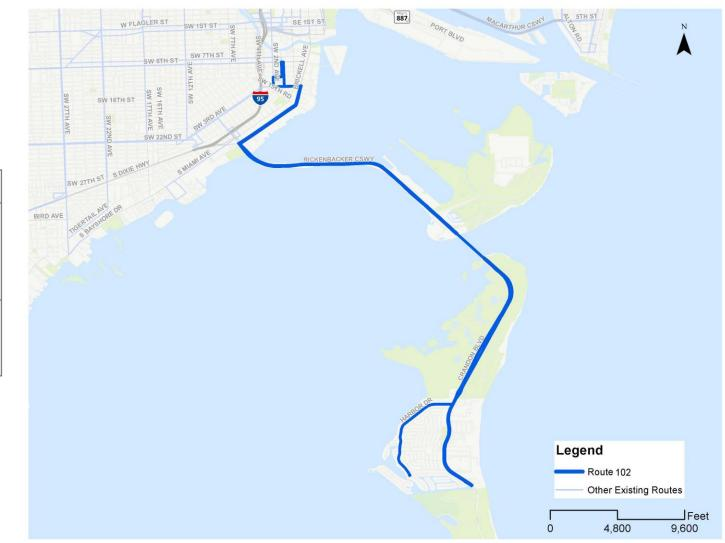


## Route 102 – B-Brickell Station-Key Biscayne

Key Destinations: Brickell Metrorail / Metromover station, Key Biscayne.

	Weekdays	Weekends
Peak Frequency	8.5/48	30/60
Off Peak Frequency	30/60	50/00
Span of Service	6:01 AM to 11:17 PM	6:07 AM to 11:17 PM

Note: Renamed to Better Bus Route 26.

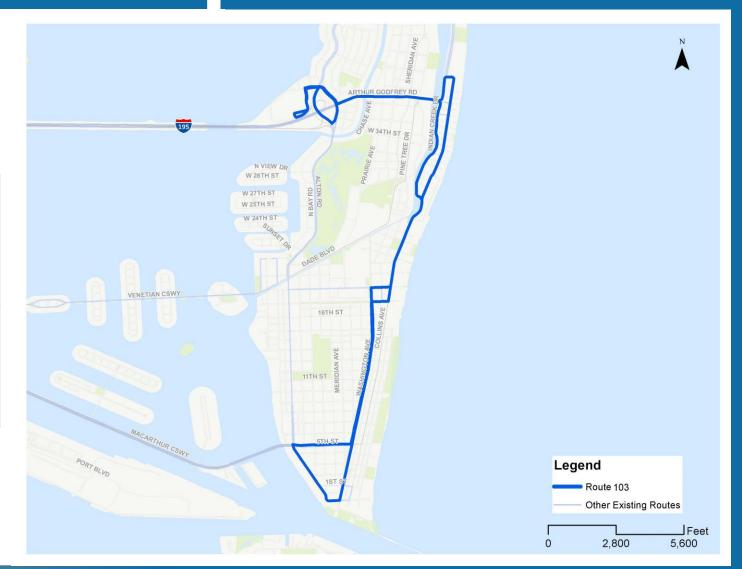


# <u>Route 103 – C-Mt Sinai Hospital-South</u> <u>Pointe</u>

Key Destinations: Mt. Sinai Medical Center, South Beach.

	Weekdays	Weekends
Peak Frequency	30	30 Sat.
Off Peak Frequency	30	45 Sun.
Span of Service	6:11 AM to 10:40 PM	5:55 AM to 10:43 PM Sat. 5:51 AM to 10:06 PM Sun.

Note: Discontinued.

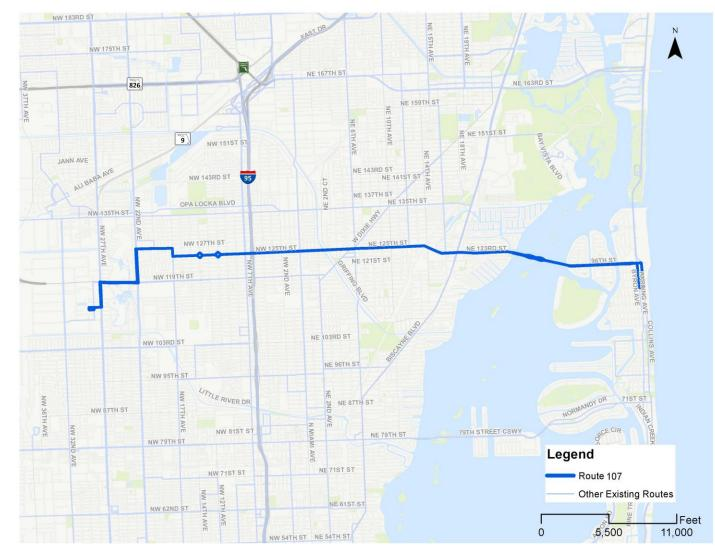


Route 107 – G-MDC North-Beach/96 St Key Destinations: Miami Dade College North Campus, Bal Harbour.

	Weekdays	Weekends
Peak Frequency	30	20
Off Peak Frequency	30	30
Span of Service	5:20 AM to 1:22 AM	6:10 AM to 12:19 AM Sat. 6:00 AM to 12:17 AM Sun.

#### Note:

Discontinued. Areas served by existing Route 107/G will be served by Better Bus Route 125.



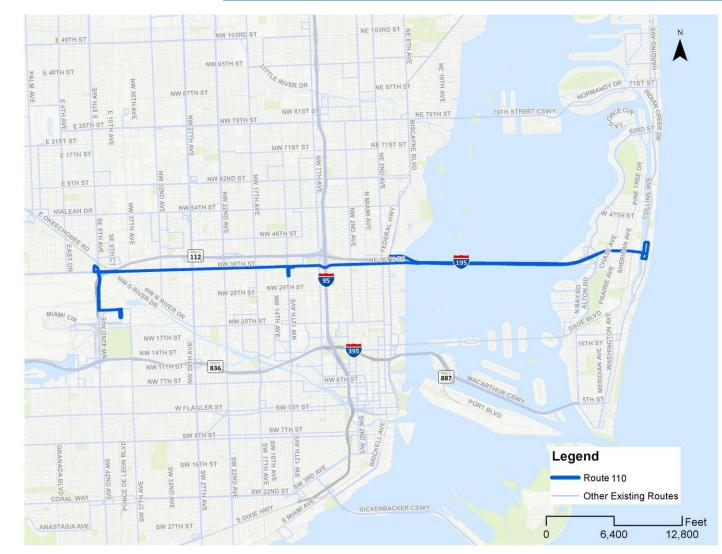
# <u>Route 110 – J-Miami Beach-Miami</u> <u>Station via 36 St</u>

Key Destinations: Miami International Airport Metrorail station, Miami Beach, Allapattah Metrorail station.

	Weekdays	Weekends
Peak Frequency	20	20
Off Peak Frequency	30	30
Span of Service	4:29 AM to 1:22 AM	4:27 AM to 1:23 AM Sat. 4:30 AM to 1:27 AM Sun.

#### Note:

Discontinued. Areas served by existing Route 110/J will be served by Better Bus Route 36.



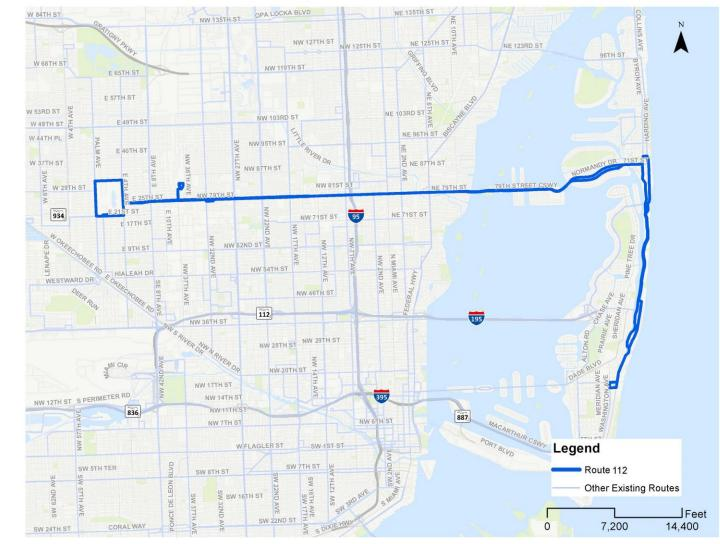
# <u>Route 112 – L-Hialeah-Miami Beach/Linc</u> <u>Rd via 79 St</u>

Key Destinations: Hialeah Metrorail station, South Beach, Amtrak Miami station, Tri-Rail Metrorail station, Northside Metrorail station.

	Weekdays	Weekends
Peak Frequency	12/24	15/30 Sat.
Off Peak Frequency	15/30	20/40/120 Sun.
Span of Service	24 hours	24 hours

#### Note:

Discontinued. Areas served by existing Route 112/L will be served by Better Bus Route 79.

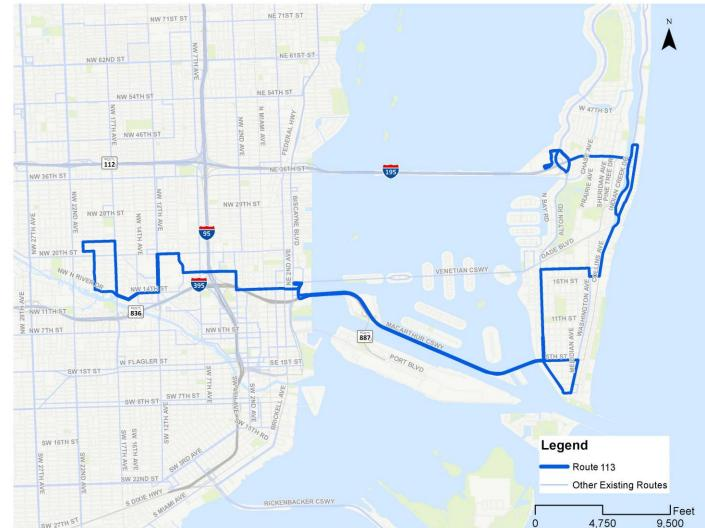


<u>Route 113 – M-Civic Center-Miami Beach</u> Key Destinations: NW 21 Ave & 22 St, Mt. Sinai Medical Center, Civic Center Metrorail station, Arsht Center Metromover station / Omni Metrobus Terminal.

	Weekdays	Weekends
Peak Frequency	45	60
Off Peak Frequency	60	60
Span of Service	5:42 AM to 10:42 PM	5:53 AM to 11:15 PM Sat. 5:54 AM to 7:10 PM Sun.

#### Note:

Discontinued. Areas served by existing Route 113/M will be served by Better Bus Route 20.

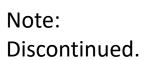


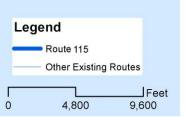
# Route 115 – Mid-North-Beach Connection

Key Destinations: Lincoln Rd to 88 St.

	Weekdays	Weekends
Peak Frequency	50	50
Off Peak Frequency	50	50
Span of Service	7:20 AM to 7:37 PM	7:20 AM to 7:33 PM

NE 103RD ST NE 96TH ST NE 87TH ST 79TH STREET CSWY NE 79TH ST NE 71ST ST NE 61ST ST S NE 54TH ST 47TH S NE'36TH ST 195 VENETIAN CSWY MACARTHUA 887

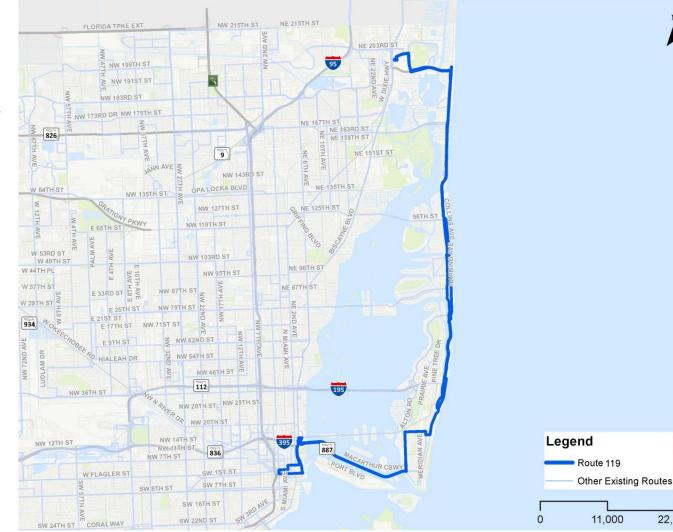




## Route 119 – S-Aventura-Downtown via **Collins Ave**

Key Destinations: Bus Terminal at Aventura Mall, Downtown Miami, Miami Beach, Adrienne Arsht Center Metromover station / Omni Metrobus terminal, Government Center Metrorail / Metromover station.

	Weekdays	Weekends
Peak Frequency	12/15	15/20 Sat.
Off Peak Frequency	15	15 Sun.
Span of Service	24 hours	24 hours



Feet

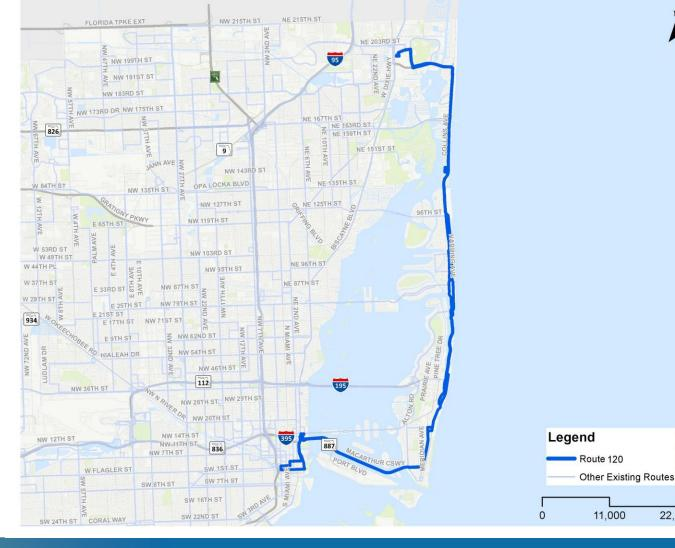
22,000

Note: Merged into Better Bus Route 1.

#### <u>Route 120 – Beach Max: Downtown-</u> <u>Aventura Mall</u>

Key Destinations: Bus Terminal at Aventura Mall, Downtown Miami, Miami Beach, Omni Metrobus Terminal / Adrienne Arsht Center Metromover station, Government Center Metrorail and Metromover station.

	Weekdays	Weekends
Peak Frequency	12/24	15/30 Sat.
Off Peak Frequency	12/24	30 Sun.
Span of Service	5:00 AM to 11:45 PM	5:49 AM to 11:35 PM Sat. 6:00 AM to 10:30 PM Sun.



\_\_\_\_Feet 22,000

Note:

Merged into Better Bus Route 1.

Route 150 – Miami Beach Airport Flyer Key Destinations: Miami International Airport Metrorail Station, Mid Beach,

	Weekdays	Weekends
Peak Frequency	20	20
Off Peak Frequency	20	20
Span of Service	5:10 AM to 12:17 AM	5:10 AM to 12:16 AM

#### Note:

South Beach.

Discontinued. Areas served by existing Route 150 will be served by Better Bus Route 20, which will connect MIA to Miami Beach.

