Existing Bus Network (South)

The route maps include the following information:

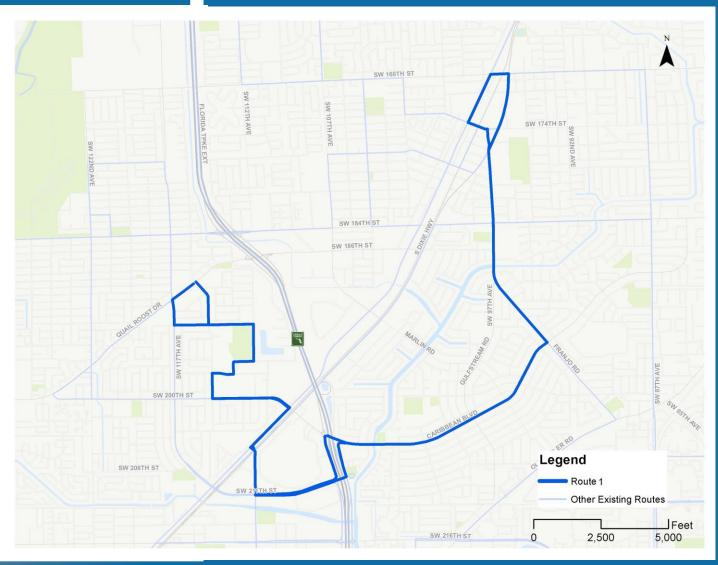
- Key Destinations: list of places/connections served by the respective transit route
- Frequency: buses per hour, listed by peak and off peak and on weekdays and weekend days
- Span of Service*: time period of operation on weekdays and weekend days
- Notes*: relationship of existing routes to proposed Better Bus routes

*Existing frequencies and spans of service reflect pre-COVID service as of November 2019

<u>Route 1 – So. Miami Hts-Perrine via</u> <u>Southland</u>

Key Destinations: Perrine, South Miami Heights, Cutler Bay, Park & Ride at 112th Ave station on South Dade TransitWay.

| | Weekdays | Weekends |
|-----------------------|--------------------------|--|
| Peak Frequency | 40 | 10 |
| Off Peak Frequency | 40 | 40 |
| Span of Service | 6:35 AM to 7:43 PM | 7:00 AM to 8:53 PM Sat 7:00 AM to 8:07 PM Sun |



Note: Renamed to Better Bus route 97

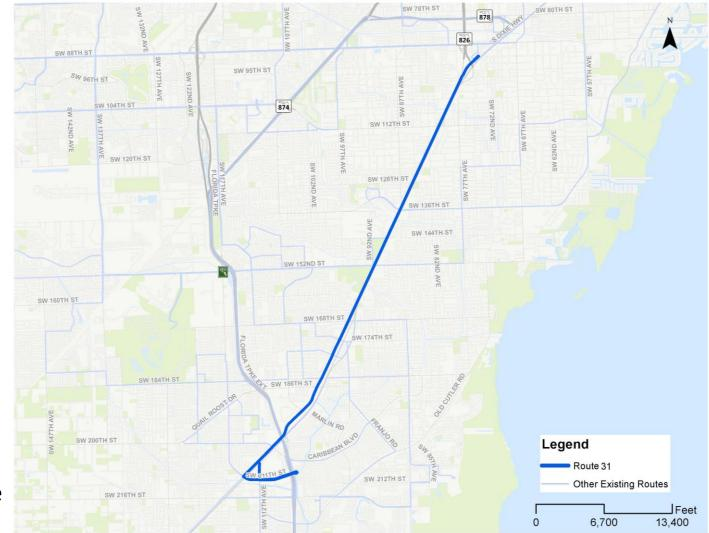
<u>Route 31 – Busway Local Cutler Bay-</u> <u>Dadeland South</u>

Key Destinations: Dadeland South Metrorail station, South Dade Government Center, 112 Ave TransitWay station / Target Park & Ride, 168 St TransitWay station and Park & Ride, 152 St TransitWay station and Park & Ride, Caribbean Village Park & Ride, Dadeland South Metrorail station.

| | Weekdays | Weekends |
|--------------------|--------------------|-----------------------|
| Peak Frequency | 30 | 30 |
| Off Peak Frequency | 30 | 50 |
| Span of Service | 5 AM to 8:55 PM | 4:59 AM to 9:10 PM |

Note:

Discontinued. Areas served by existing Route 31 will be served by Better Bus Route 38.

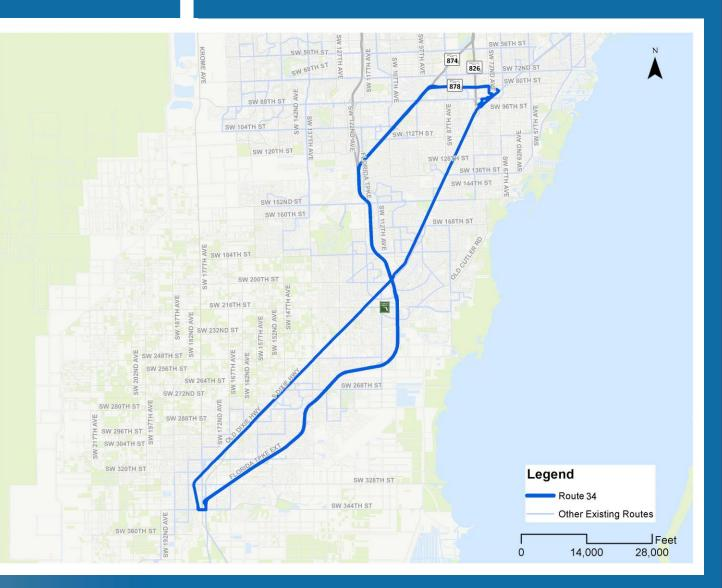


Route 34 – Express: FL City to Dadeland South

Key Destinations: Florida City, Dadeland South Metrorail station, Park & Ride lots at SW 344 St, SW 296 St, SW 244 St, and SW 112 Ave (Target).

| | Weekdays | Weekends |
|--------------------|--|------------|
| Peak Frequency | 10 | No Service |
| Off Peak Frequency | No Service | NO SEIVICE |
| Span of Service | 4:55 AM to 8:50 PM 3:45 PM to 8:05 PM | No Service |

Note: No change in the Better Bus Network.



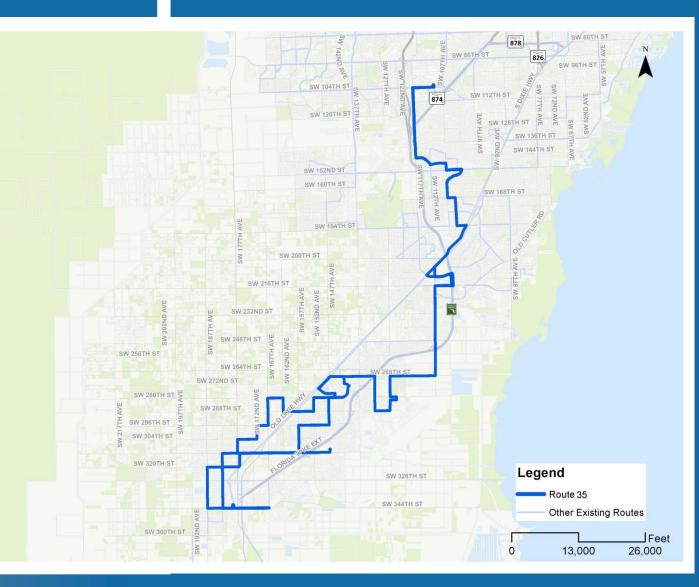
Route 35 – MDC Kendall-FL City via Cutler Bay

Key Destinations: Miami-Dade College Kendall Campus, Florida City, Richmond Heights, Perrine, Cutler Bay, Naranja, Homestead, South Dade TransitWay stations at 184 St, Marlin Rd, 200 St (Caribbean) Park & Ride, 112 Ave (Target) Park & Ride, and 344 St Park & Ride.

| | Weekdays | Weekends |
|-----------------------|---------------------------|---|
| Peak Frequency | 20/40 | 20/60 |
| Off Peak Frequency | 20/40 | 30/60 |
| Span of Service | 4:57 AM to 12:44 AM | 6:25 AM to 11:10 PM Sat. 6:35 AM to 9:10 PM Sun. |

Note:

Better Bus Route 248 will serve the west side of the Transitway. Better Bus Route 107 will serve existing 35 alignment north of Southland Mall. Will be DTPW operated.



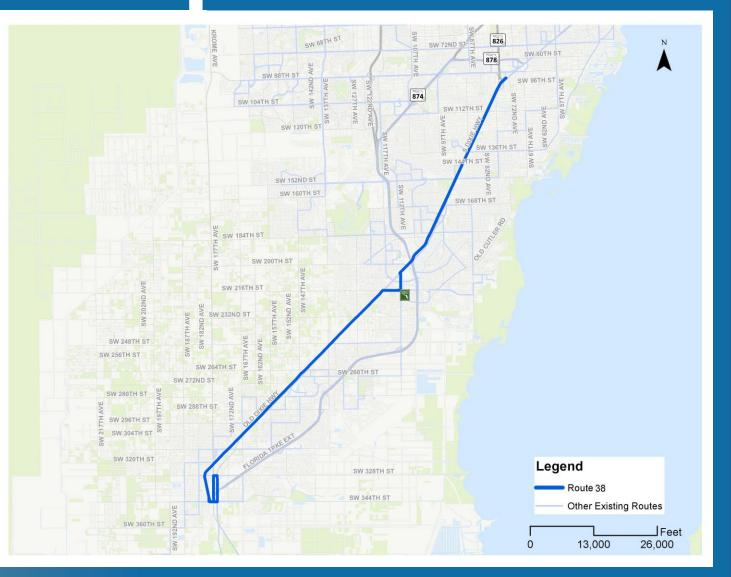
Route 38 – Busway Max: FL City to Dadeland South

Key Destinations: Florida City, Dadeland South Metrorail station, Goulds, all Park & Ride lots along the TransitWay.

| | Weekdays | Weekends |
|--------------------|----------|----------|
| Peak Frequency | 10 | 20 |
| Off Peak Frequency | 20 | 20 |
| Span of Service | 24 hours | 24 hours |

Note:

Weekday frequency changed from 10 to 12 min peaks and 20 to 15 min midday.



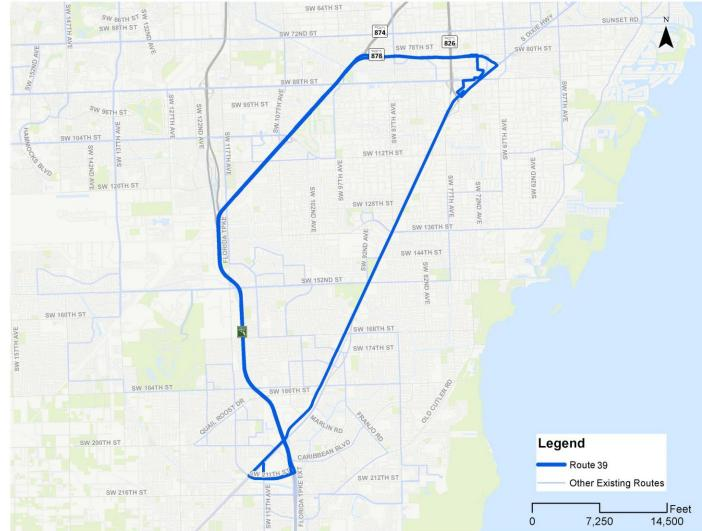
Route 39 – Express: South Dade Govt Center-Dadeland South

Key Destinations: South Dade Government Center, Dadeland South Metrorail stationm, Park & Ride lots at SW 112 Ave (Target), SW 200 St (Caribbean Village), SW 168 St, and SW 152 St.

| | Weekdays | Weekends |
|--------------------|---|------------|
| Peak Frequency | 15 | No Service |
| Off Peak Frequency | No Service | NO SELVICE |
| Span of Service | 5:30 AM to 8:44 PM 4 PM to 7:15 PM | No Service |

Note:

Frequency will be changed from 15 to 12 min.

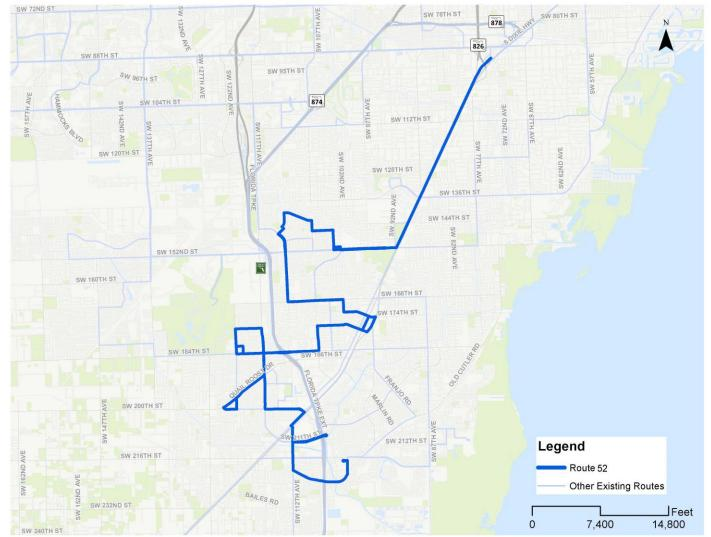


Route 52 – Goulds to Dadeland South Station Key Destinations: Dadeland South Metrorail station, Cutler Bay, Richmond Heights, Perrine, and South Miami Heights, Park & Ride lots along the TransitWay at SW 152 St, SW 200 St (Caribbean Village), and SW 112 Ave (Target).

| | Weekdays | Weekends |
|--------------------|------------------------|---|
| Peak Frequency | 30 | 45/60 Sat. |
| Off Peak Frequency | 45 | 60/70 Sun. |
| Span of Service | 4:28 AM to 11:55 PM | 5:47 AM to 11:52 PM Sat. 5:53 AM to 11:43 Sun. |

Note:

Quail Roost and South Dade Gvt Ctr deviations will be eliminated. Routing to SW 122 Ave different on weekends. Rerouted to use Homestead Ave through Perrine. Better 30 min midday frequency.



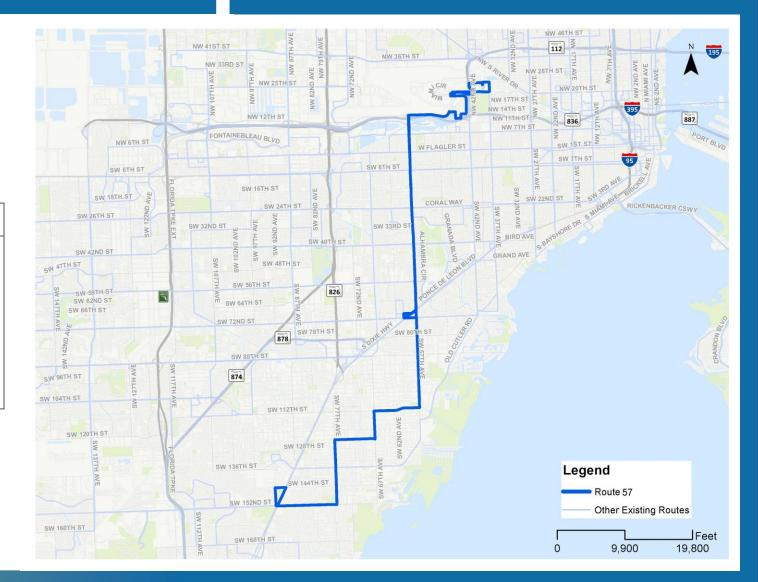
<u>Route 57 – Miami Station to SW 152 St</u> <u>via 57 Ave</u>

Key Destinations: Miami International Airport Metrorail station, Palmetto Bay, South Miami Metrorail station.

| | Weekdays | Weekends |
|--------------------|-----------------------|------------|
| Peak Frequency | 50/60 | |
| Off Peak Frequency | 60 | No service |
| Span of Service | 6:00 AM to 7:28 PM | |

Note:

Discontinued. Areas served by existing Route 57 will be served by Better Bus Route 56 and Peak 73.



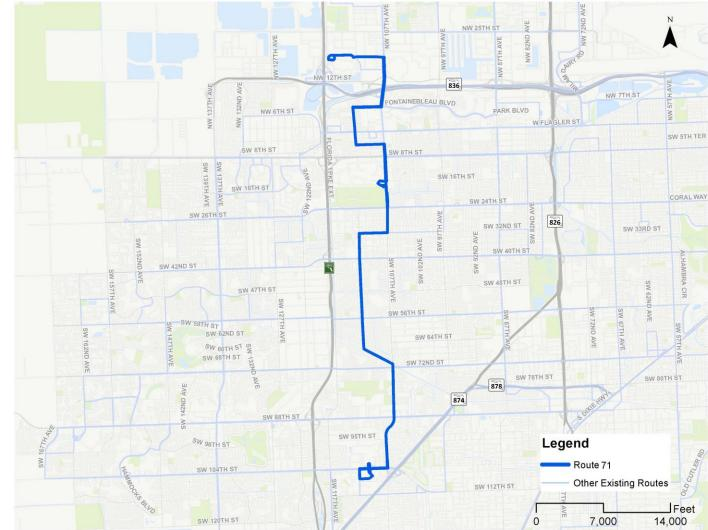
<u>Route 71 – Dolphin Mall-MDC Kendall</u> <u>via 107/112 Ave</u>

Key Destinations: Miami Dade College Kendall Campus, Dolphin Mall Metrobus terminal, FIU Maidique Campus Metrobus terminal.

| | Weekdays | Weekends |
|--------------------|--------------------------|--|
| Peak Frequency | 30 | 60 |
| Off Peak Frequency | 60 | |
| Span of Service | 6:04 AM to 8:40 PM | 7:00 AM to 7:10 PM Sat. 9:35 AM to 6:6:26 PM Sun. |

Note:

Renamed to Better Bus Route 107. Route will be extended to serve areas existing route 35 serves north of Southland Mall.



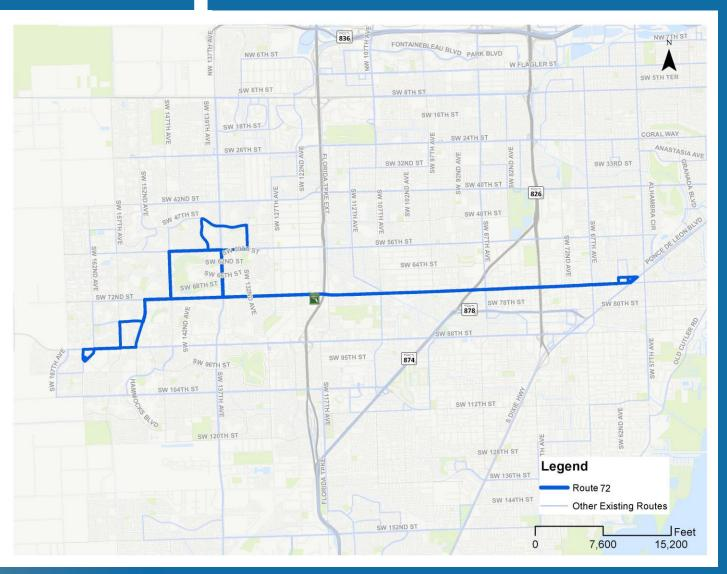
Route 72 – S Miami-162 Ave via 72 St

Key Destinations: SW 56 St & SW 132 Ave, South Miami Metrorail station, West Kendall Transit Terminal / Park & Ride.

| | Weekdays | Weekends |
|--------------------|-----------------------|--|
| Peak Frequency | 30/60 | 60 |
| Off Peak Frequency | 30/60 | 60 |
| Span of Service | 5:03 AM to 9:07 PM | 6:09 AM to 8:37 PM Sat. 6:08 AM to 8:34 PM Sun. |

Note:

Branch along SW 137 Ave to Miller/47 St loop will be eliminated. There also will be minor alignment change on SW 152 Ave. No deviation to SW 56 St on weekends.



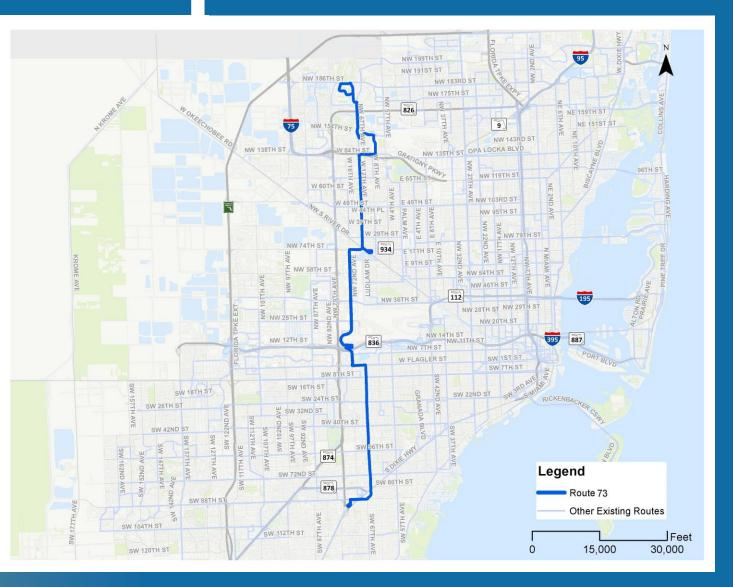
<u>Route 73 – NW Dade-Dadeland South via</u> <u>67/72 Ave</u>

Key Destinations: Park & Ride at Miami Gardens Dr and NW 73 Ave, Dadeland South Metrorail station, Okeechobee Metrorail station.

| | Weekdays | Weekends |
|--------------------|------------------------|--|
| Peak Frequency | 30 | 60 |
| Off Peak Frequency | 40 | 60 |
| Span of Service | 4:48 AM to 10:28 PM | 6:00 AM to 9:34 PM Sat. 7:35 AM to 7:27 PM Sun. |

Note:

Will be truncated at Okeechobee Station. Serves new Jackson West campus. Will be truncated at DLN Station.



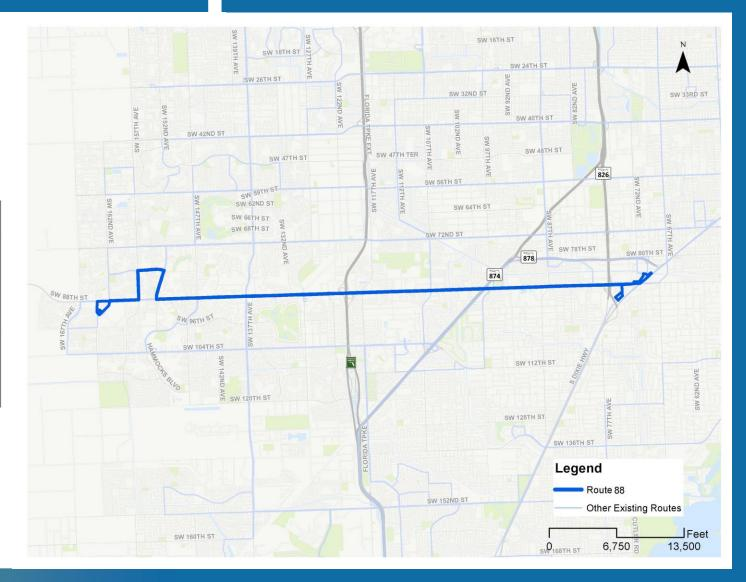
Route 88 – 162 Ave to Dadeland North via 88 St

Key Destinations: West Kendall Transit Terminal / Park & Ride, Dadeland North Metrorail station.

| | Weekdays | Weekends |
|--------------------|-----------------------|-----------------------|
| Peak Frequency | 20 | 30 |
| Off Peak Frequency | 30 | 50 |
| Span of Service | 4:59 AM to 1:32 AM | 5:05 AM to 1:22 AM |

Note:

Better Bus Network will provide new branch to SW 104 St.



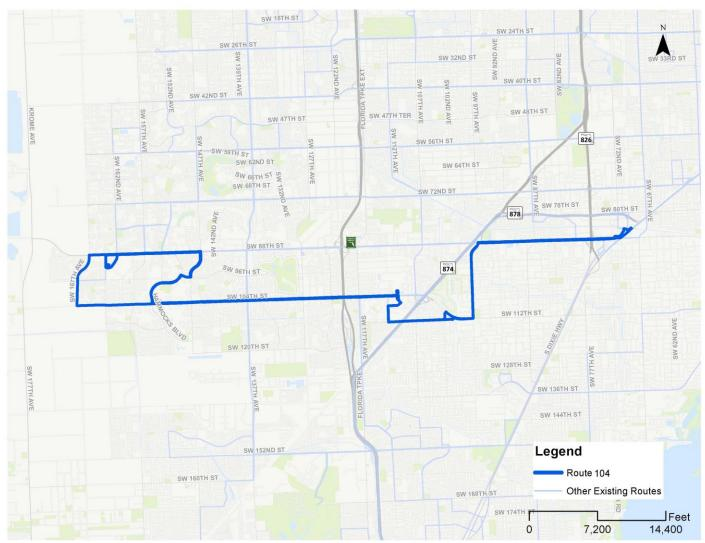
Route 104 – Hammocks-MDC-Dadeland North via 104 St

Key Destinations: West Kendall Transit Terminal / Park & Ride, Dadeland North

| Metroral station. | Weekdays | Weekends |
|--------------------|------------------------|---|
| Peak Frequency | 30/40 | 60 |
| Off Peak Frequency | 45 | |
| Span of Service | 5:15 AM to 10:11 PM | 5:18 AM to 10:05 PM Sat. 6:18 AM to 9:55 PM Sun. |

Note:

Route will be truncated at MDC Kendall campus. Better Bus Route 88 will serve areas to the west along SW 104 St to West Kendall Terminal.

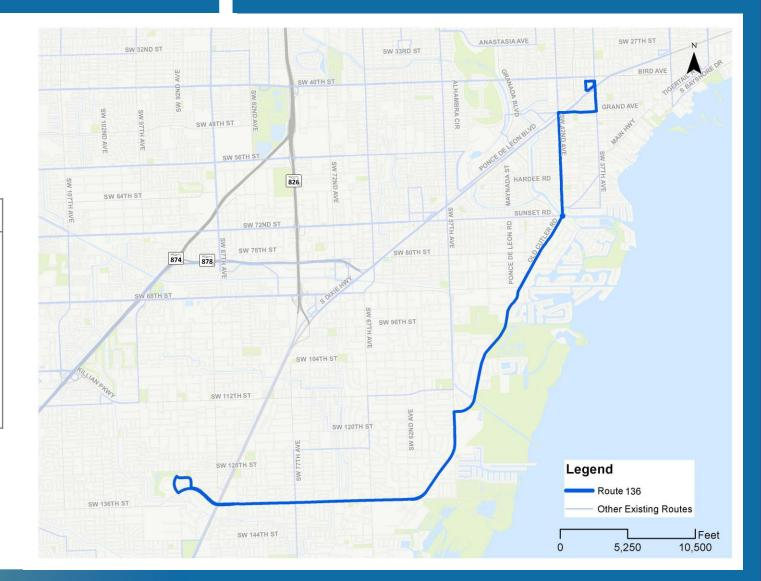


Route 136 – Douglas Rd-Old Cutler-SW 136 St

Key Destinations: Douglas Rd Metrorail station, SW 136 St and 89 Pl (The Falls).

| | Weekdays | Weekends |
|--------------------|---|------------|
| Peak Frequency | 40 | |
| Off Peak Frequency | No service | |
| Span of Service | 7:00 AM to 9:05 AM; 3:00 PM to 5:02 PM | No service |

Note: Discontinued.



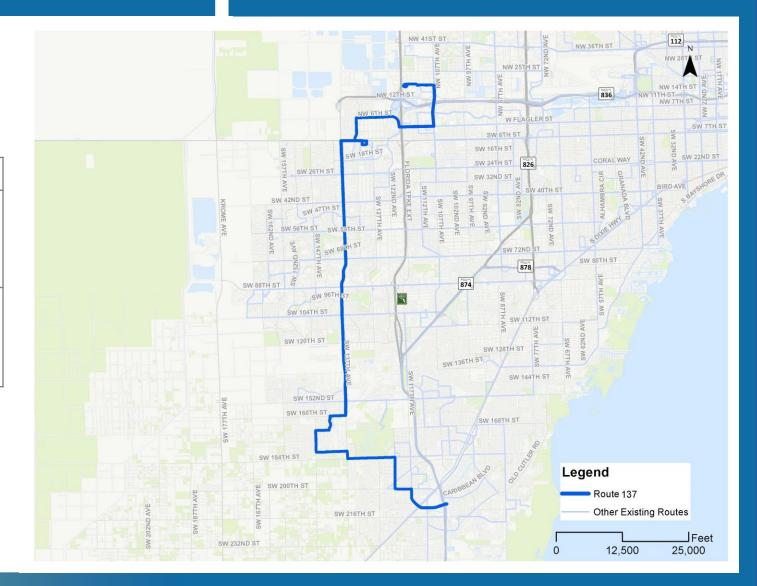
Route 137 – West Dade Connection

Key Destinations: South Dade Government Center, Dolphin Mall.

| | Weekdays | Weekends |
|--------------------|------------------------|--|
| Peak Frequency | 30 | 45 |
| Off Peak Frequency | 45 | 45 |
| Span of Service | 5:25 AM to 10:38 PM | 5:30 AM to 10:26 PM Sat. 5:30 AM to 10:21 PM Sun. |

Note:

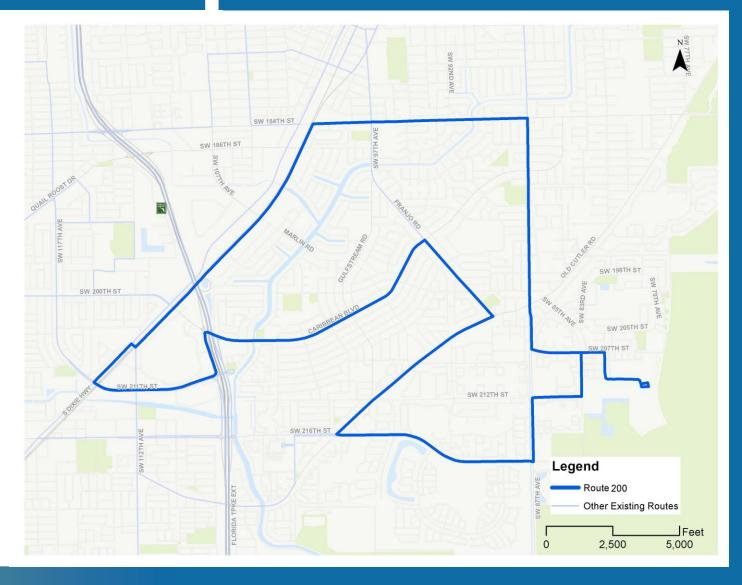
Will be realigned to serve discontinued route 51 alignment west of Turnpike, FIU, and improved midday frequency from 45 to 30 min.



Route 200 – Cutler Bay Local

Key Destinations: SW 112 Ave (Target) TransitWay station / Park & Ride.

| | Weekdays | Weekends |
|--------------------|-----------------------|---|
| Peak Frequency | 60 | 60 |
| Off Peak Frequency | 60 | |
| Span of Service | 8:40 AM to 5:33 PM | 8:40 AM to 5:33 PM Sat. 10:40 AM to 4:33 PM Sun. |

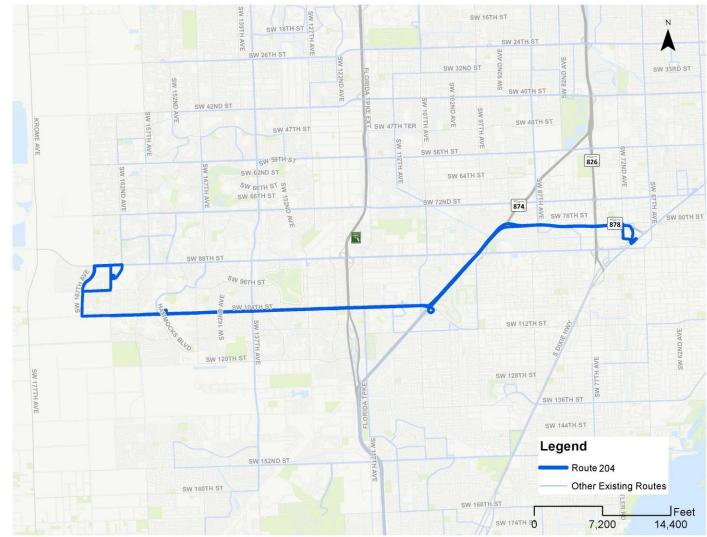


Route 204 – Killian Kat

Key Destinations: West Kendall Transit Terminal/Park & Ride Lot, Killian Drive, Dadeland North Metrorail station.

| | Weekdays | Weekends |
|--------------------|--|-------------|
| Peak Frequency | 8.5 | No Service |
| Off Peak Frequency | No Service | NO SEI VICE |
| Span of Service | 5:26 AM to 10:14 AM; 2:55 PM to 9:23 PM | No Service |

Note: Frequency and span reduced in Better Bus.



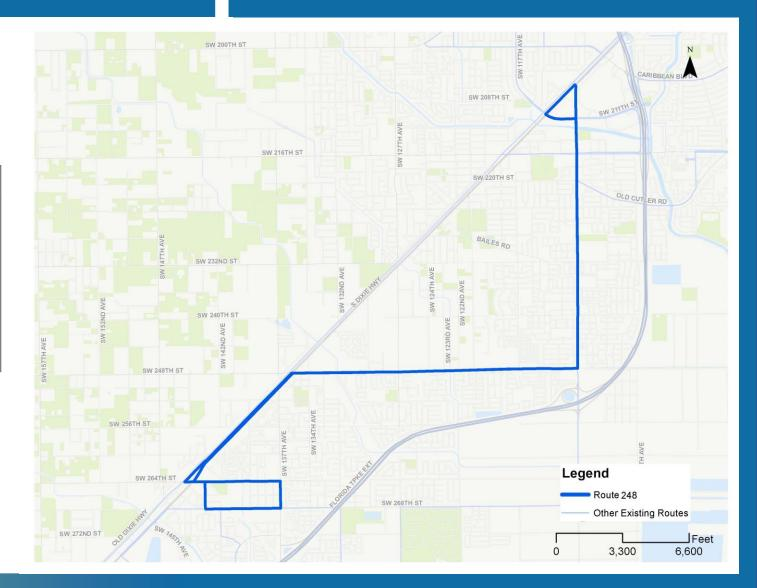
Route 248 – Princeton Circulator

Key Destinations: Southland Mall, Cutler Bay, South Dixie Hwy and SW 264 St, Naranja.

| | Weekdays | Weekends |
|--------------------|-----------------------|------------|
| Peak Frequency | 60 | |
| Off Peak Frequency | 60 | No service |
| Span of Service | 6:00 AM to 7:50 PM | |

Note:

The Better Bus Network will provide weekend services and serve areas west of transitway currently served by existing route 35A to Florida City.



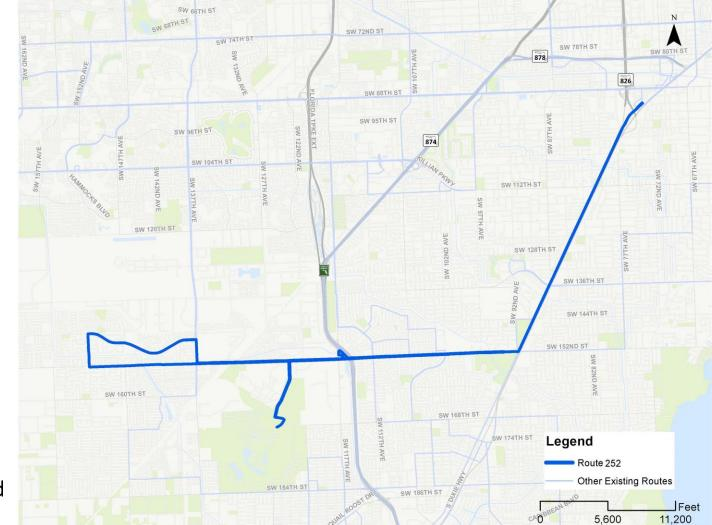
Route 252 – Coral Reef Max

Key Destinations: Country Walk, SW 152 Street/Coral Reef Drive, ZooMiami, SW 117 Avenue Park & Ride Lot, SW 152 Street Park & Ride Lot, South Miami-Dade Busway (enters at 144 Street), Dadeland South Metrorail station.

| | Weekdays | Weekends |
|--------------------|-----------------------|--|
| Peak Frequency | 20/25 | 60 |
| Off Peak Frequency | 60 | 00 |
| Span of Service | 5:28 AM to 9:12 PM | 5:17 AM to 7:29 PM Sat. 5:21 AM to 7:28 PM Sun. |

Note:

Renamed to Better Bus Route 152. Truncated at transitway.



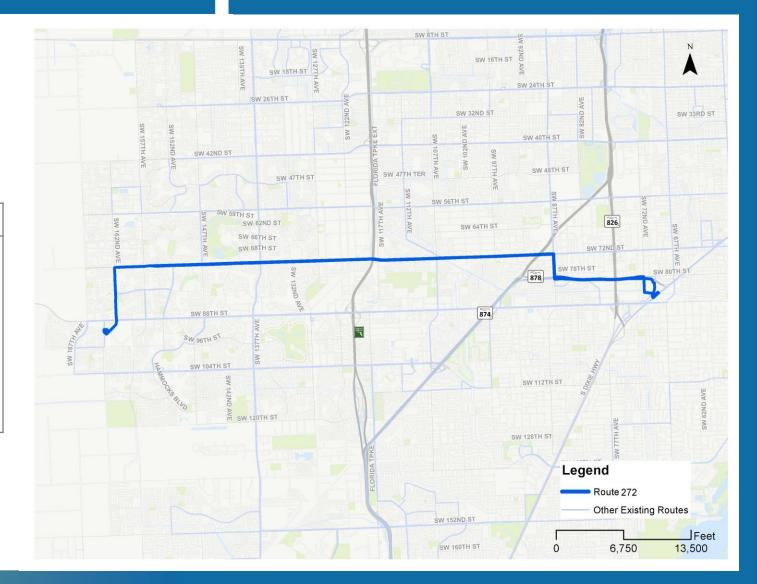
Route 272 – Sunset Kat

Key Destinations: West Kendall Transit Terminal/Park and Ride, Dadeland North Metrorail station.

| | Weekdays | Weekends |
|--------------------|---|------------|
| Peak Frequency | 20 | |
| Off Peak Frequency | No service | |
| Span of Service | 5:41 AM to 9:50 AM; 2:50 PM to 8:07 PM | No service |

Note:

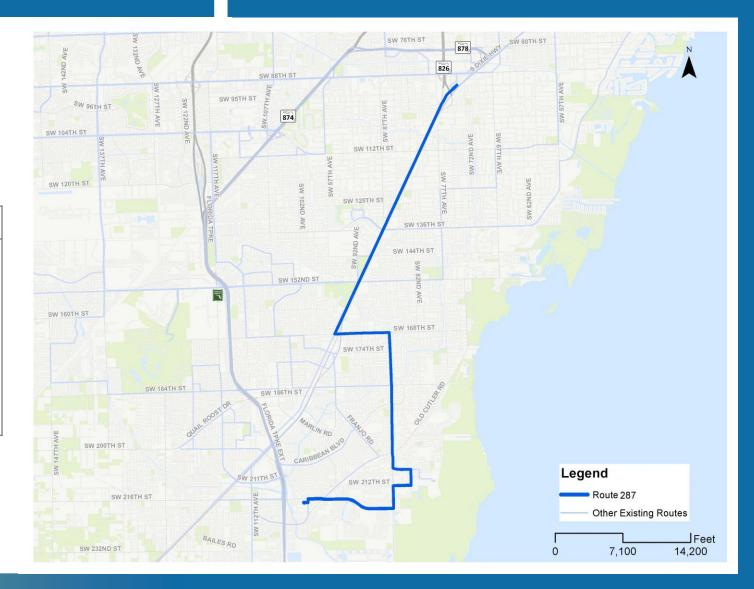
Frequency will be modified to 30 min in the Better Bus Network.



<u>Route 287 – Saga Bay Max</u>

Key Destinations: S Dade Health Center, Dadeland South Metrorail station, TransitWay Park and Ride Lots at SW 168 St and SW 152 St.

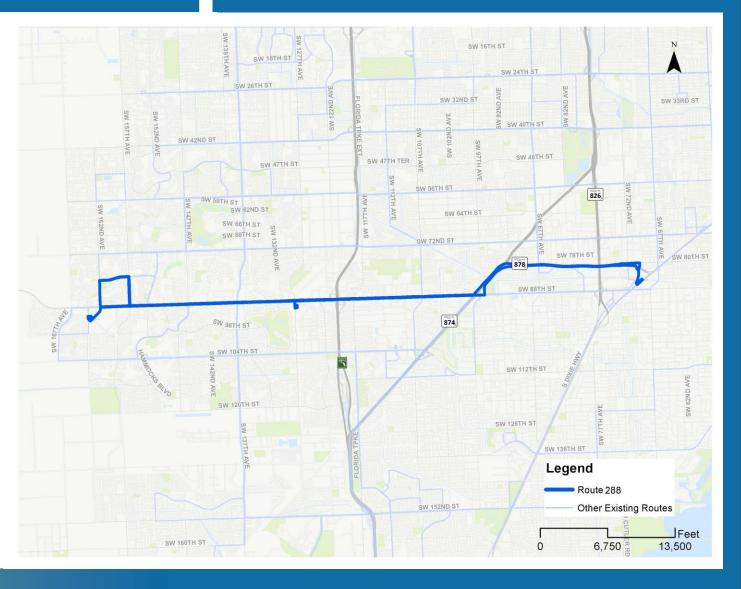
| | Weekdays | Weekends |
|--------------------|--|------------|
| Peak Frequency | 30 | |
| Off Peak Frequency | No service | Nesservice |
| Span of Service | 5:46 AM to 10:00 AM; 3:40 PM to 7:36 PM | No service |



Route 288 – Kendall Cruiser

Key Destinations: West Kendall Terminal Park and Ride at SW 162 Ave, Dadeland North Metrorail station, 127 Avenue Park and Ride.

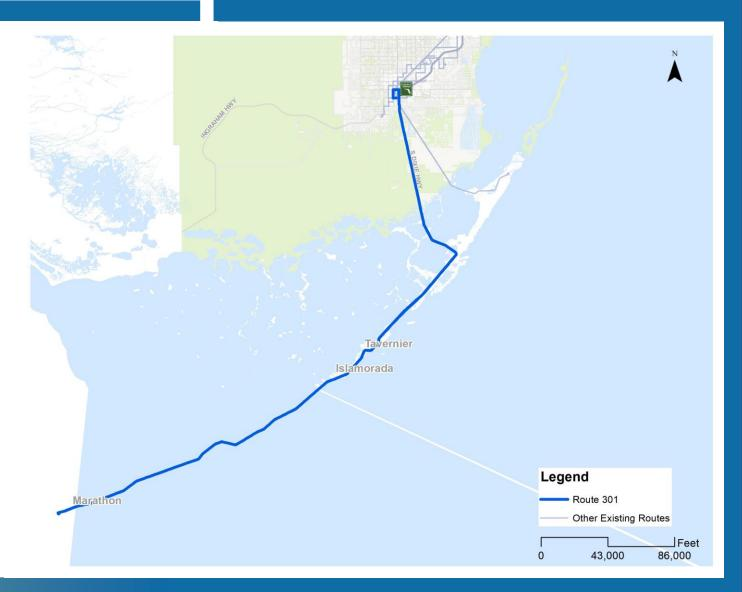
| | Weekdays | Weekends |
|--------------------|--|------------|
| Peak Frequency | 7.5/15 | |
| Off Peak Frequency | No service | No comico |
| Span of Service | 5:28 AM to 10:00 AM; 3:23 PM to 8:06 PM | No service |



Route 301 – Dade/Monroe Express

Key Destinations: Park and Ride Lot at the SW 344 St TransitWay station in Florida City, Key Largo, Tavernier, Islamorada, and Marathon in the Florida Keys.

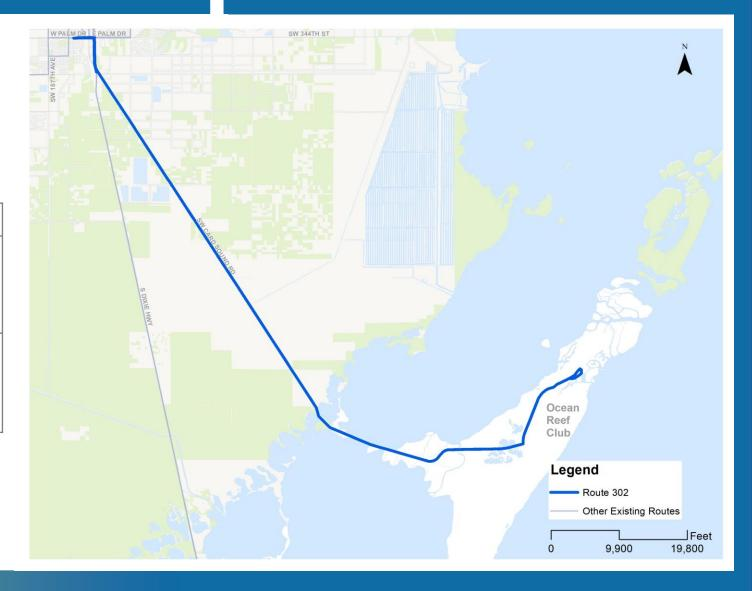
| | Weekdays | Weekends |
|--------------------|-----------------------|-----------------------|
| Peak Frequency | 30/60 | 30/105 |
| Off Peak Frequency | 30/105 | |
| Span of Service | 5:10 AM to 1:10 AM | 5:10 AM to 1:10 AM |



Route 302 – Card Sound Express

Key Destinations: Florida City City Hall, W. Palm Dr., US 1, Card Sound Road, Ocean Reef Club.

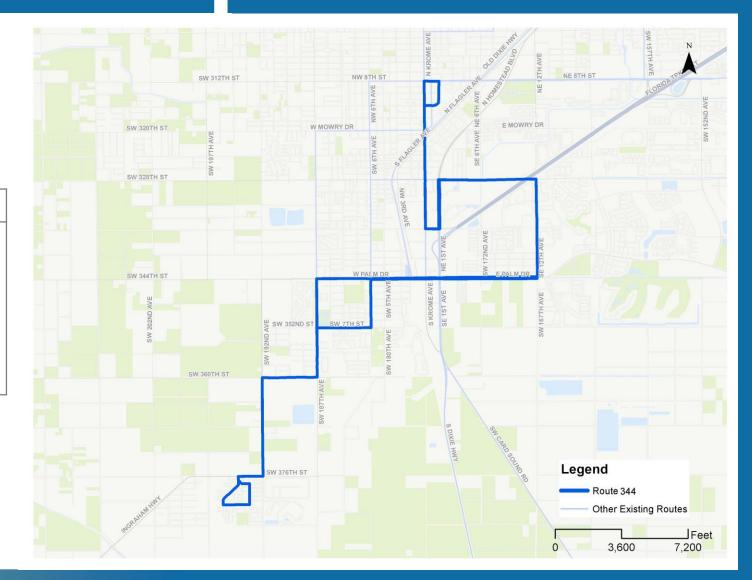
| | Weekdays | Weekends |
|--------------------|------------|------------|
| Peak Frequency | 90 | 90 |
| Off Peak Frequency | No service | 90 |
| | 5:30 AM to | 5:30 AM to |
| Span of | 8:30 AM; | 8:30 AM; |
| Service | 2:35 PM to | 2:35 PM to |
| | 5:35 PM | 5:35 PM |



Route 344 – MDC Homestead to FL City

Key Destinations: Homestead, Florida City, Everglades Village.

| | Weekdays | Weekends |
|--------------------|-----------------------|------------|
| Peak Frequency | 60 | No service |
| Off Peak Frequency | 60 | |
| Span of Service | 6:20 AM to 6:37 PM | |



Route 500 – Midnight Owl

Key Destinations: Government Center Metrorail station, Dadeland South Metrorail station, all Metrorail stations between Government Center and Dadeland South.

| | Weekdays | Weekends |
|--------------------|------------------------|------------------------|
| Peak Frequency | No service | 60 |
| Off Peak Frequency | 60 | |
| Span of Service | 12:32 AM to 5:32 AM | 12:32 AM to 5:32 AM |

836 NW 12TH ST NW 11TH S NW 7TH ST SW 1ST ST W FLAGLER ST SW 7TH ST SW 5TH TER SW 8TH ST SW 16TH ST SW 22ND S CORAL WAY SW 24TH ST RICKENBACKER CSWY ANASTASIA AVE SW 27TH ST SW 33RD ST SW 40TH ST 826 874 GRAND AVE SW 48TH ST POINCIANA AVE SW 56TH ST HARDEE RD SW 64TH ST SUNSET RD SW 72ND ST SW 78TH ST SW 80TH ST 878 Legend SW 88TH ST Route 500 Other Existing Routes SW 96TH ST Feet 5,300 10,600 SW 104TH ST 0