

ADVISORY #08

Miami-Dade County
Department of Transportation and Public Works

The Underline Phase 2 Project Project # No. CIP178-DTPW2018-CT2

CONSTRUCTION SCHEDULE:

Construction Starts: August 30th, 2021. **Construction Ends:** December 28th, 2023.

LANE CLOSURE & DETOUR INFORMATION:

To do this work safely, it will be necessary to perform lanes closures along US1 from Vizcaya Station to SW 19th Avenue, and detour pedestrian and bicycle traffic from the current M-Path into the City's local streets. All efforts are being made to minimize the impact from the construction activities to area residents, pedestrians, bicyclists, Metrorail and Metrobus patrons, businesses, and motorists.

CONSTRUCTION EVENTS:

US1 Lane Closures:

- Daytime: One south bound lane will be closed from 9:30AM to 3:30AM on Monday thru Friday.
- Nighttime: Two south bound lanes will be closed from 9:00PM to 5:00AM on Sunday thru Thursday.

M-Path Detours:

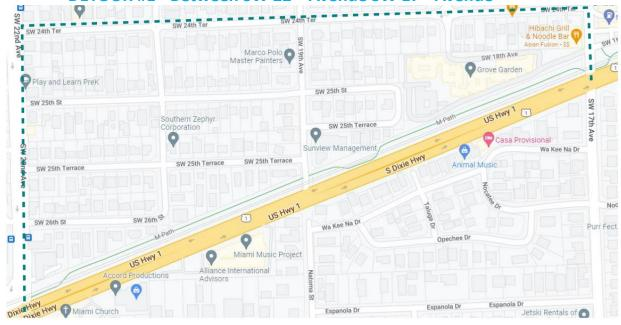
- Detour # 1: (See map below)
 - o Location: between SW 22nd Avenue and SW 17th Avenue
 - o Detour Route: Traffic detoured thru 24th Terrace.
- Detour # 2: (See map below)
 - o Location: between SW 17th Avenue to Vizcaya Station (SW 31st Road)
 - o Detour Route: Traffic detoured thru SW 1st Avenue.
- Detour # 3: (See map below)
 - o Location: between Vizcaya Station (SW 31st Road) and SW 26th Road
 - o Detour Route: Traffic detoured thru SW 1st Avenue.
- Detour # 4: (See map below)
 - o Location: between SW 26th Road and SW 15th Road
 - Detour Route: Traffic detoured thru SW 1st Avenue (sidewalk across the street)
- Detour # 5: (See map below)
 - o Location: between SW 15th Road to SW 13th Road
 - o Detour Route: Pedestrian Traffic detoured thru SW 2nd Ave and Bike traffic thru SW 1st Ave.

For questions or additional information, please contact Sandy Antonio at TheUnderline@miamidade.gov or at (305) 375-2810.





DETOUR #1 - Between SW 22nd Avenue SW 17th Avenue



DETOUR #2 - Between SW 17th Avenue to Vizcaya Station (SW 31st Road)



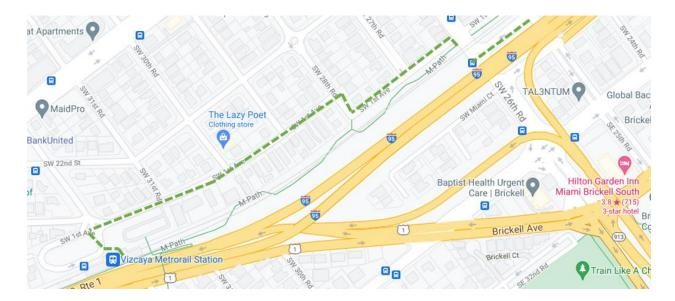




DETOUR #2 (Continued) - Between SW 17th Avenue to Vizcaya Station (SW 31st Road)



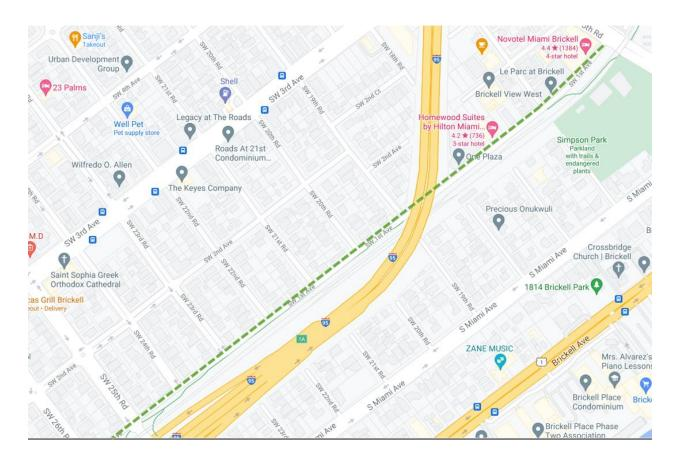
DETOUR #3 - Between Vizcaya Station (SW 31st Road) to SW 26th Road







DETOUR #4 - Between SW 26th Road & SW 15th Road







DETOUR #5 - Between SW 15th Road to SW 13th Road

