Better Bus Network (Northeast)

The route maps include the following information:

- Key Destinations: list of places/connections served by the respective transit route

- Frequency: buses per hour, listed by peak and off peak and on weekdays and weekend days

- Span of Service: time period of operation on weekdays and weekend days

- Notes: relationship of proposed Better Bus routes to existing routes

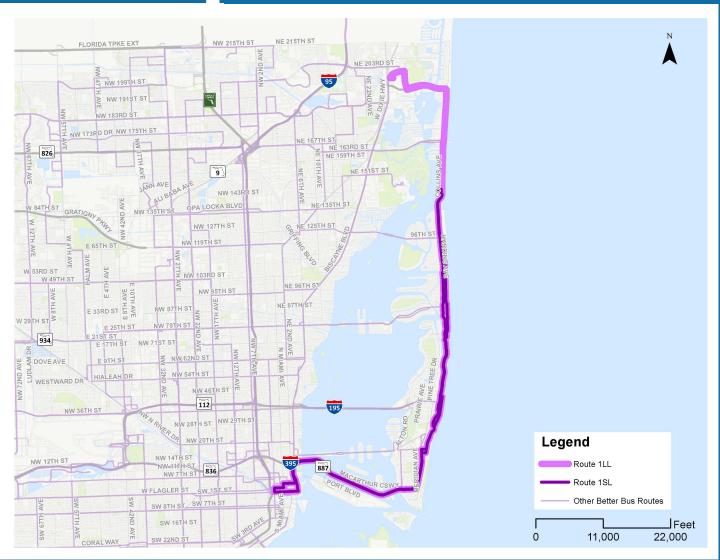
<u>Better Bus Route 1 – Downtown to</u> Aventura Mall

Key Destinations: Bus Terminal at Aventura Mall, Downtown Miami, Miami Beach, Government Center Metrorail and Metromover station.

	Weekdays	Weekends
Peak Frequency	7.5/15	7.5/15 Sat 10/30 Sun
Off Peak Frequency	7.5/15	
Span of Service	24 hours	24 hours

Note:

Will serve same alignment as existing route 120 except for Omni terminal and stops north of 186 St in Sunny Isles Beach. All day frequency 7.5 min. to Haulover and 15 min. to Aventura.



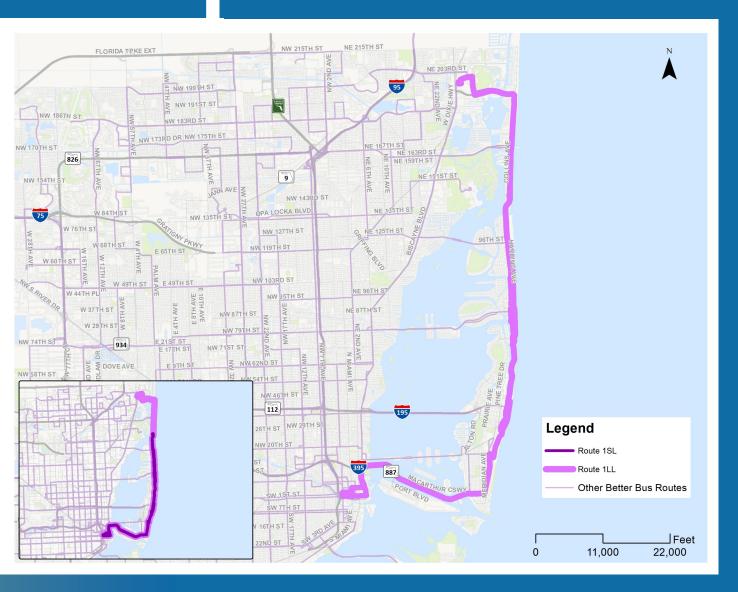
<u>Better Bus Route 1 – Downtown to</u> <u>Aventura Mall (LL)</u>

Key Destinations: Bus Terminal at Aventura Mall, Downtown Miami, Miami Beach, Government Center Metrorail and Metromover station.

	Weekdays	Weekends
Peak Frequency	15	15 Sat 30 Sun
Off Peak Frequency	15	
Span of Service	24 hours	24 hours

Note:

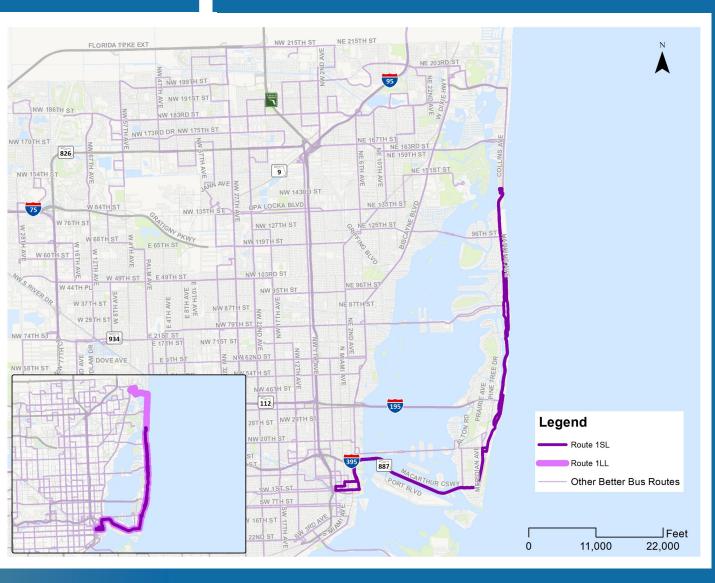
Will serve same alignment as existing route 120 except for Omni terminal and stops north of 186 St in Sunny Isles Beach.



<u>Better Bus Route 1 – Downtown to</u> <u>Aventura Mall (SL)</u>

Key Destinations: Haulover, Downtown Miami, Miami Beach, Government Center Metrorail and Metromover station.

	Weekdays	Weekends
Peak Frequency	15	15 Sat 15 Sun
Off Peak Frequency	15	
Span of Service	4:00 AM to 12:00 AM	5:00 AM to 12:00 AM



Note:

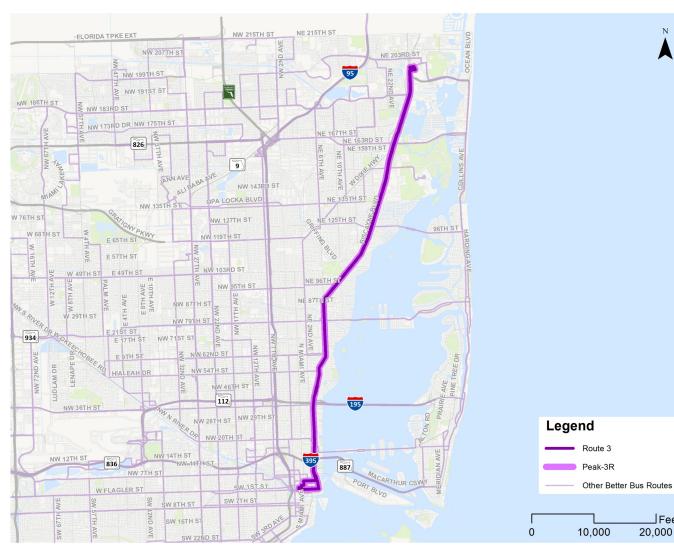
Will serve same alignment as existing route 120 except for Omni terminal.

Better Bus Route 3 – Aventura-Downtown via Biscayne Blvd

Key Destinations: Bus Terminal at Aventura Mall, Adrienne Arsht Center Metromover station, Downtown Metrobus terminal.

	Weekdays	Weekends
Peak Frequency	15	15 Sat 15 Sun
Off Peak Frequency	15	
Span of Service	24 hours	24 hours

Note: No deviation to Mall at 163 St (transfer to 75).



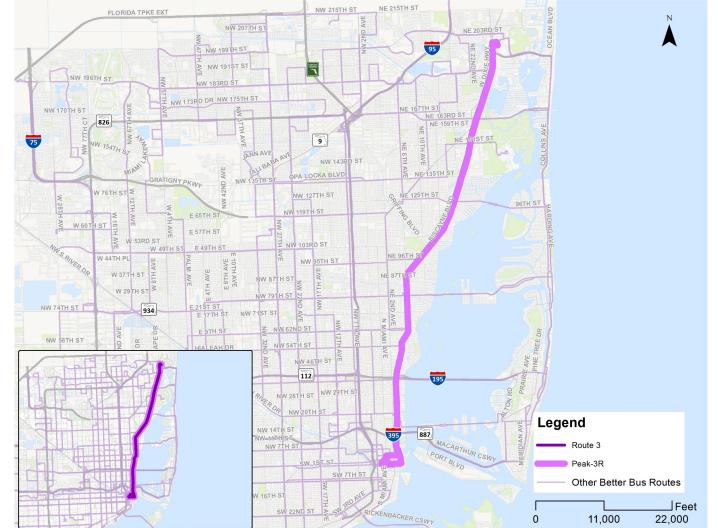
Feet

<u>Better Bus Route Peak 3R – Aventura-</u> <u>Downtown via Biscayne Blvd</u>

Key Destinations: Bus Terminal at Aventura Mall, Adrienne Arsht Center Metromover station, Downtown Metrobus terminal.

	Weekdays	Weekends
Peak Frequency	20	No service
Off Peak Frequency	No service	
Span of Service	6:00 AM to 9:00 AM; 4:00 PM to 7:00 PM	No service

Note: No deviation to Mall at 163 St (transfer to 75).



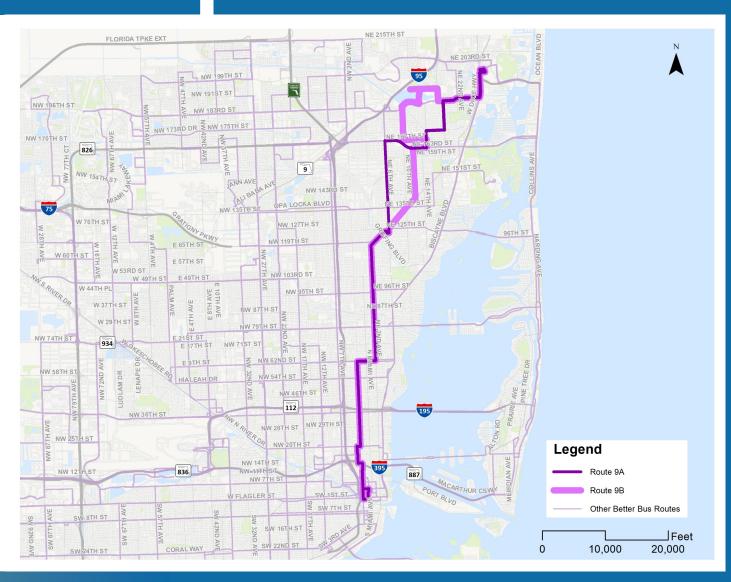
<u>Better Bus Route 9 – Aventura-Downtown</u> via NE 2 & NW 2 Ave

Key Destinations: Aventura Mall terminal, 167 St Metrobus terminal, Downtown Metrobus terminal.

	Weekdays	Weekends
Peak Frequency	10/20	15/30 Sat 20/40 Sun
Off Peak Frequency	15/30	
Span of Service	4:00 AM to 12:00 AM	5:00 AM to 12:00 AM



Consolidated with routes 2, 10, 19, 210. The route branches on the northern end to cover a larger area and becomes one route at Miami Gardens Dr into Aventura Mall terminal.



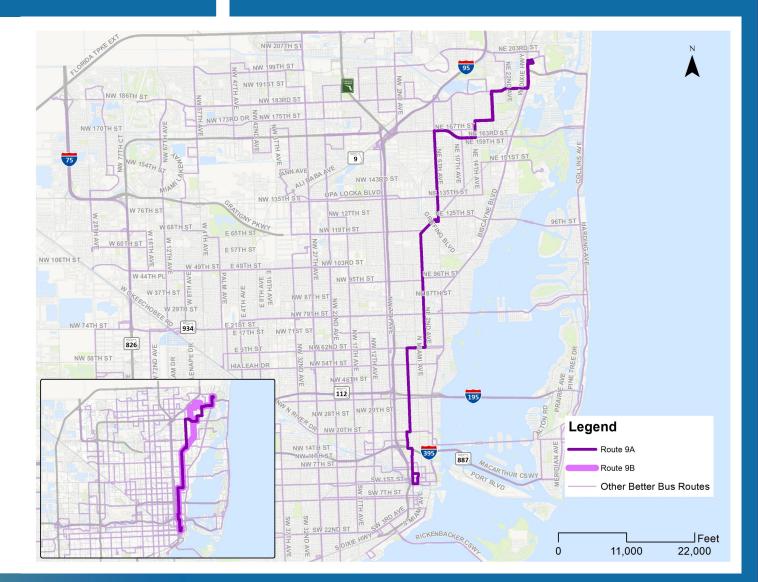
Better Bus Route 9A – Aventura-Downtown via NE 2 & NW 2 Ave

Key Destinations: Aventura Mall terminal, 167 St Metrobus terminal, Downtown Metrobus terminal.

	Weekdays	Weekends
Peak Frequency	20	30 Sat 40 Sun
Off Peak Frequency	30	
Span of Service	4:00 AM to 12:00 AM	5:00 AM to 12:00 AM Sat 6:00 AM to 8:00 PM Sun

Note:

Consolidated with routes 2, 10, 19, 210. The route branches on the northern end to cover a larger area and becomes one route at Miami Gardens Dr into Aventura Mall terminal.



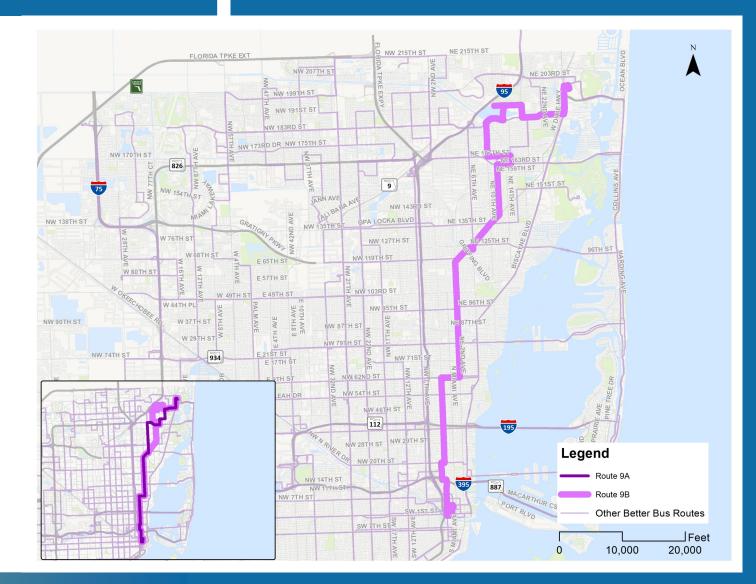
Better Bus Route 9B – Aventura-Downtown via NE 2 & NW 2 Ave

Key Destinations: Aventura Mall terminal, 167 St Metrobus terminal, Downtown Metrobus terminal.

	Weekdays	Weekends
Peak Frequency	20	30 Sat 40 Sun
Off Peak Frequency	30	
Span of Service	4:00 AM to 12:00 AM	5:00 AM to 12:00 AM

Note:

Consolidated with routes 2, 10, 19, 210. The route branches on the northern end to cover a larger area and becomes one route at Miami Gardens Dr into Aventura Mall terminal.



Better Bus Route 12 – Northside-Vizcaya

Key Destinations: Northside Metrorail station, Allapattah Metrorail station, Santa Clara Metrorail station, Civic Center Metrorail station, Vizcaya Metrorail station.

	Weekdays	Weekends
Peak Frequency	15	15 Sat 20 Sun
Off Peak Frequency	15	
Span of Service	4:00 AM to 12:00 AM	5:00 AM to 12:00 AM

V 37TH ST NE 87TH S NW 87TH ST 12TH AVE E 33RD ST 3 NW 81ST S TET CSWY W 29TH ST NE 79TH ST NW 79TH S W 23RD ST W 21ST ST E 21ST ST 934 NE 71ST ST NW 71ST ST W 17TH ST E 17TH ST **NW 62ND** 9TH ST DOVEAVE NE 54TH S NW 54TH ST ALEAH DR WESTWARD DR NW 46TH ST 112 195 NW 36TH 5 NW 29TH ST NW 28TH ST 95 NW 21 NW 201 NW 17TH ST 395 NW 14TH ST S PERIMETER RE NW 12TH ST 887 NW 11TH'S 836 NW 7TH ST NW 6TH S W FLAGLER ST SW 7 SW 5TH TER SW 8TH ST MS MS 17TH AVE SW 16TH ST Legend Route 12 SW 22NE SW 24TH ST Other Better Bus Routes Feet ANASTASIA AVE SW 27TH ST SW 33RD ST 0 5,600 11,200

Note:

Existing Route 12 truncated at Vizcaya Station. Better Bus Route 17 will serve Mercy Hospital.

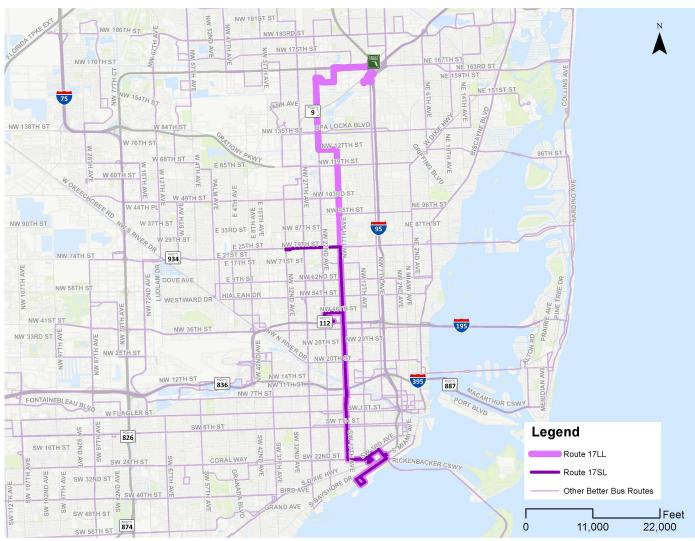
<u>Better Bus Route 17 – Golden Glades-</u> <u>Mercy Hospital</u>

Key Destinations: Golden Glades, Vizcaya Metrorail station, Earlington Heights Metrorail station, Mercy Hospital

	Weekdays	Weekends
Peak Frequency	15/30	15/30 Sat 20/40 Sun
Off Peak Frequency	15/30	
Span of Service	4:00 AM to 12:00 AM	5:00 AM to 12:00 AM Sat 6:00 AM to 8:00 PM Sun

Note:

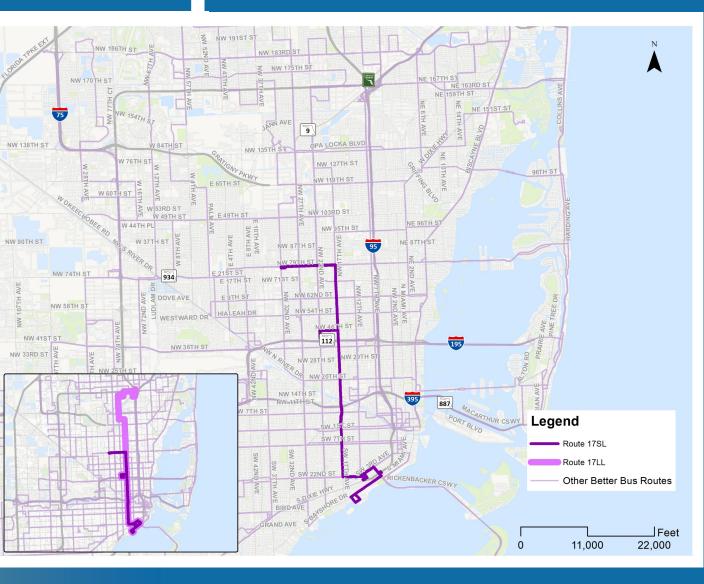
Existing Route 17 extended to Mercy Hospital and truncated at Golden Glades. No short-turn to NW 7 Ave at 95 St.



<u>Better Bus Route 17 – Golden Glades-</u> <u>Mercy Hospital (SL)</u>

Key Destinations: Golden Glades, Vizcaya Metrorail station, Earlington Heights Metrorail station.

	Weekdays	Weekends
Peak Frequency	30	30 Sat 40 Sun
Off Peak Frequency	30	
Span of Service	4:00 AM to 12:00 AM	5:00 AM to 12:00 AM Sat 6:00 AM to 8:00 PM Sun



Note:

Existing Route 17 extended to Mercy Hospital and truncated at Golden Glades. No short-turn at NW 95 St.

<u>Better Bus Route 17 – Golden Glades-</u> <u>Mercy Hospital (LL)</u>

Key Destinations: Golden Glades, Vizcaya Metrorail station, Earlington Heights Metrorail station.

	Weekdays	Weekends
Peak Frequency	30	30 Sat 40 Sun
Off Peak Frequency	30	
Span of Service	4:00 AM to 12:00 AM	5:00 AM to 12:00 AM Sat 5:00 AM to 12:00 AM Sun

NW 183RD S NW 170TH ST NE 163RD S PA LOCKA BLVI NW 138TH ST NW 135TH ST W 76TH ST NW-127TH ST 96TH ST NW 119TH ST W 60TH ST o ≥ w 53RD ST NW 103RD ST W 49TH ST NE 96TH N 44TH PL NW 95TH ST E 8TH AVE NW 90TH ST W 37TH ST NE 87TH ST NW 87TH ST Z 95 NW 74TH ST 934 E 17TH ST NW NW 62ND S DOVE AVE E 9TH S NW 58TH S WESTWARD DR HIALEAH DE NW 46TH ST NW 41ST ST 112 195 NW 36TH ST NW 33RD ST NW 29TH NW 28TH ST NW 20TH S NW 14TH ST 887 Legend UR CSW SW 7TH Route 17SL Route 17LL RICKENBACKER CSWY Other Better Bus Routes AND AVI Feet 11,000 0 22,000

Note:

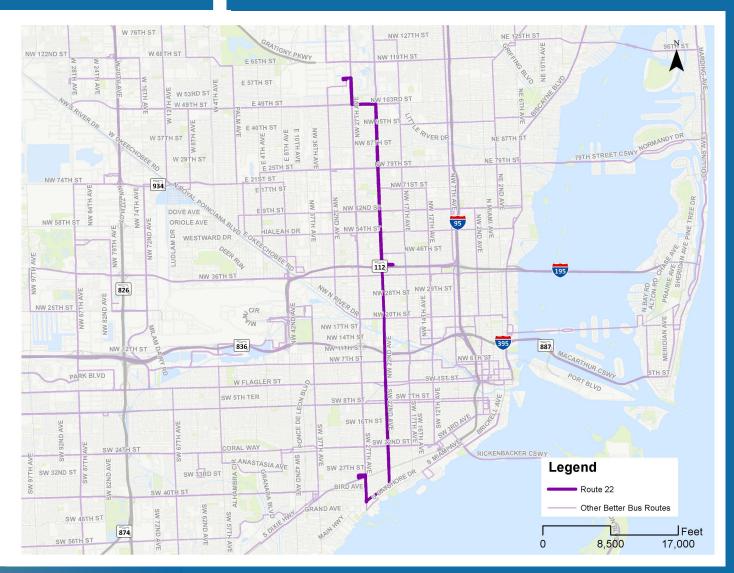
Existing Route 17 extended to Mercy Hospital and truncated at Golden Glades. No short-turn at NW 95 St.

Better Bus Route 22 – MDC North-Coconut Grove

Key Destinations: Miami-Dade College North, Earlington Heights Metrorail station, Coconut Grove Metrorail station.

	Weekdays	Weekends
Peak Frequency	30	30 Sat 30 Sun
Off Peak Frequency	30	
Span of Service	5:00 AM to 11:00 PM	5:00 AM to 12:00 AM Sat 5:00 AM to 10:00 PM Sun

Note: Existing Route 22 truncated at MDC North.



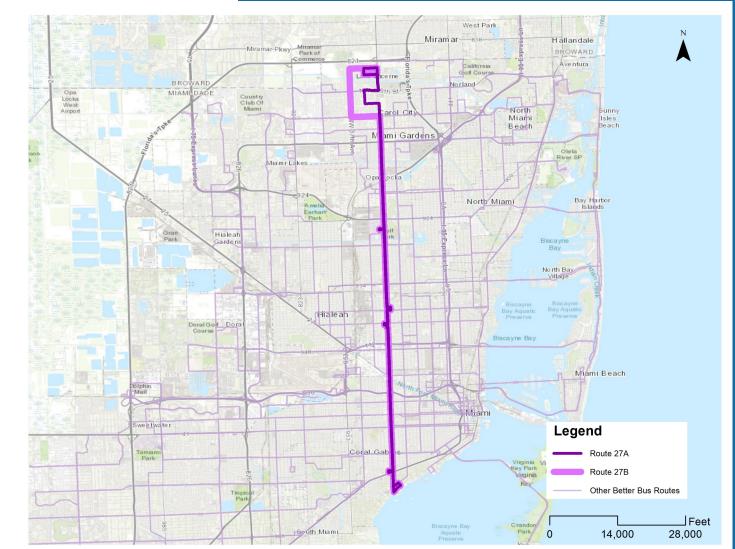
Better Bus Route 27– Coconut Grove-Calder via NW 27 Ave

Key Destinations: Miami Gardens, Coconut Grove Metrorail station, Dr Martin Luther King, Jr. Metrorail station, Brownsville Metrorail station.

	Weekdays	Weekends
Peak Frequency	10/20	15/30 Sat 20/40 Sun
Off Peak Frequency	15/30	
Span of Service	24 hours	24 hours

Note:

Extension to Coconut Grove and minor routing modification on north end.

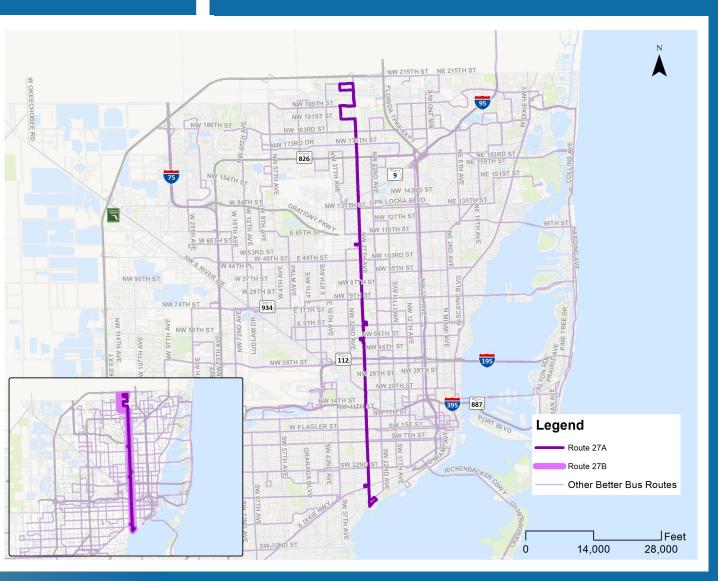


Better Bus Route 27A- Coconut Grove-

Calder via NW 27 Ave

Key Destinations: Miami Gardens, Coconut Grove Metrorail station, Dr Martin Luther King, Jr. Metrorail station, Brownsville Metrorail station.

	Weekdays	Weekends
Peak Frequency	20	30 Sat
Off Peak Frequency	30	40 Sun
Span of Service	4:00 AM to 12:00 AM	5:00 AM to 12:00 AM Sat 6:00 AM to 10:00 PM Sun



Note:

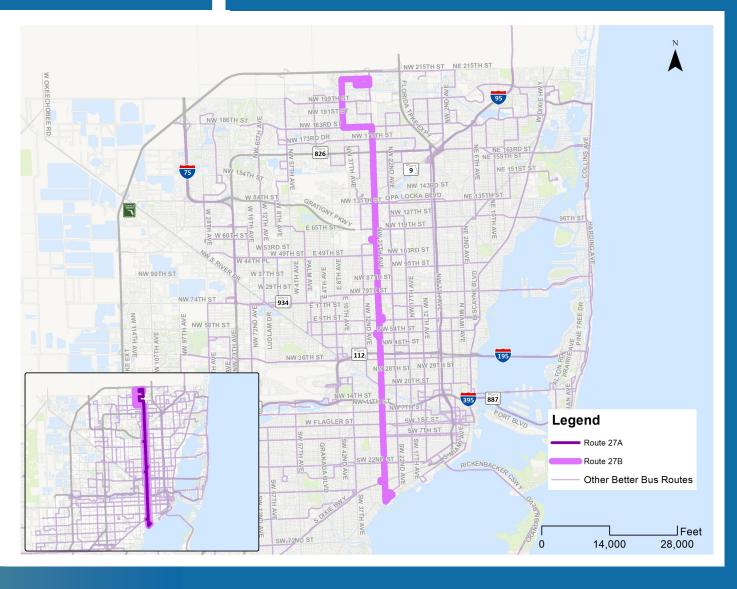
Extension to Coconut Grove and minor routing modification on north end.

Better Bus Route 27B- Coconut Grove-

Calder via NW 27 Ave

Key Destinations: Miami Gardens, Coconut Grove Metrorail station, Dr Martin Luther King, Jr. Metrorail station, Brownsville Metrorail station.

	Weekdays	Weekends
Peak Frequency	20	30 Sat 40 Sun
Off Peak Frequency	30	
Span of Service	24 hours	24 hours



Note:

Extension to Coconut Grove and minor routing modification on north end.

Better Bus Route 32 – Miami Gardens-**Earlington Heights**

Key Destinations: Miami Gardens, Opalocka Tri-Rail station, Santa Clara Metrorail station, Earlington Heights Metrorail station.

	Weekdays	Weekends
Peak Frequency	30	30 Sat
Off Peak Frequency	30	30 Sun
Span of Service	5:00 AM to 11:00 PM	5:00 AM to 12:00 AM Sat 5:00 AM to 10:00 PM Sun

NW 175TH S NW 173R NE 167TH ST NW 170TH ST NW 169TH ST NE 163RD ST 826 NE 159TH ST NE 151ST ST 75 Ĩ NW 151ST ST 1A NE 143RD ST NW 143RD S NE 135TH ST NW 138TH ST I OCKA BLVD W 84TH OPA NW 135TH ST W 76TH ST NW 127TH ST NE 125TH ST NW 122ND ST W 68TH S NW 119TH ST E 65TH ST 8 ¥ W 60TH ST ≲ E 57TH ST NW 106TH ST NW 103RD ST E 49TH S W 49TH ST NE 96TH S W 44TH PL NW 95TH ST E 40TH ST NW 90TH ST W 37TH ST NE 87TH S NW 87TH ST 79TH STREET CSW W 29TH ST W 79TH ST E 25TH ST NW 71ST 21ST ST NW 74TH S 934 E 17TH S 74TH E 9TH ST DOVE AVE NW 58TH ST ORIOLE AVE W 54TH ST HALEAH DE WESTWARD DR Legend NW 46TH ST NW 41ST ST 112 Route 32 NW 36TH ST Other Better Bus Routes NW 33RD ST NW 28TH ST NW 29TH ST NW 25TH ST SCIR NW 20TH 0 8,700

FLORIDA TPKE EXT

NW 202ND S

NW 186TH ST

NW 178TH ST

NW 215TH ST

NW 207TH ST

NW 183RD ST

NW 199TH ST

NW 191ST S

NE 215TH ST

95

Feel

17,400

Note:

Existing Route 32 truncated at Earlington Heights Station. Route 20 serves portions south of 36 St.

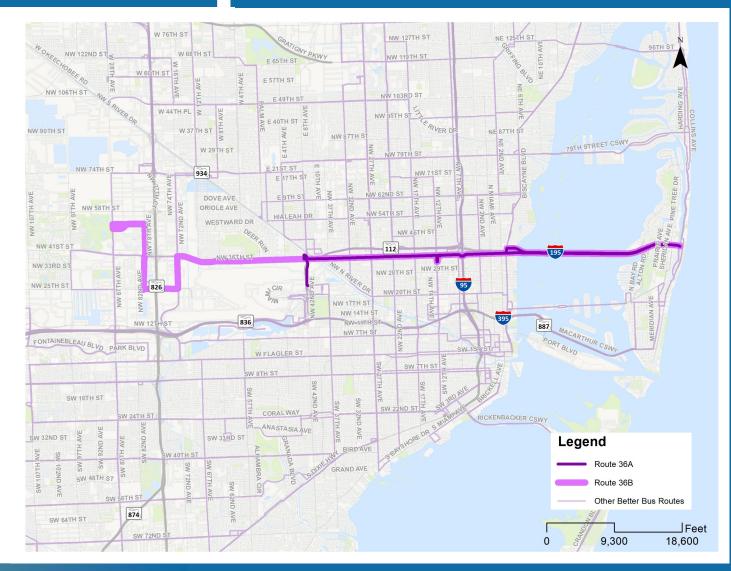
<u>Better Bus Route 36 – Miami Beach-</u> <u>Airport/Doral</u>

Key Destinations: Miami International Airport, Downtown Doral, Allapattah Metrorail station, Miami Beach.

	Weekdays	Weekends
Peak Frequency	15/30	30 Sat 20/40 Sun
Off Peak Frequency	15/30	
Span of Service	4:00 AM to 12:00 AM	5:00 AM to 12:00 AM

Note:

Existing service is consolidated with route 110/J into one continuous route every 15 minutes to the beach from NW 42 Ave. Truncated in Doral. Deviated to serve new Jackson West Campus.



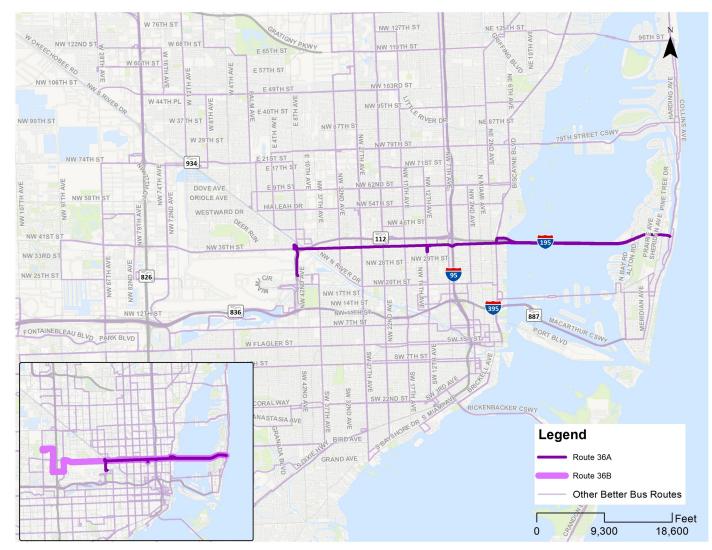
<u>Better Bus Route 36A – Miami Beach-</u> <u>Airport/Doral</u>

Key Destinations: Miami International Airport, Downtown Doral, Allapattah Metrorail station, Miami Beach.

	Weekdays	Weekends
Peak Frequency	30	30 Sat 40 Sun
Off Peak Frequency	30	
Span of Service	4:00 AM to 12:00 AM	5:00 AM to 12:00 AM

Note:

Existing service is consolidated with route 110/J into one continuous route every 15 minutes to the beach from NW 42 Ave. Truncated in Doral. Deviated to serve new Jackson West Campus.



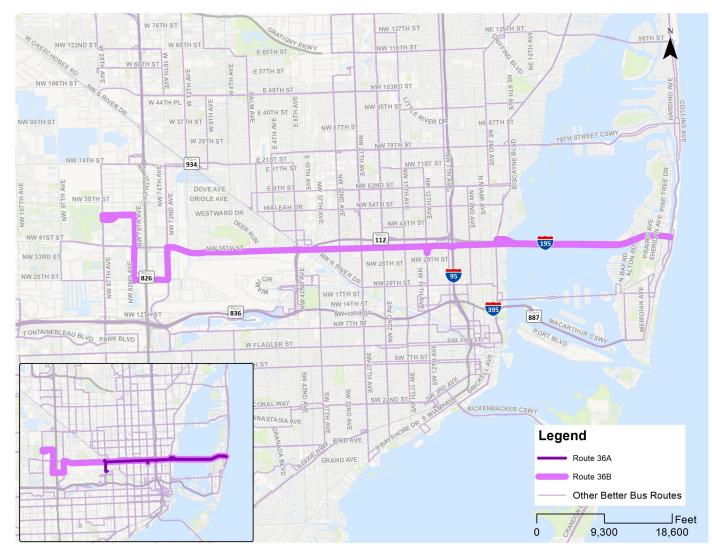
Better Bus Route 36B – Miami Beach-Airport/Doral

Key Destinations: Downtown Doral, Allapattah Metrorail station, Miami Beach.

	Weekdays	Weekends
Peak Frequency	30	30 Sat
Off Peak Frequency	30	40 Sun
Span of Service	4:00 AM to 12:00 AM	5:00 AM to 12:00 AM Sat 6:00 AM to 8:00 PM Sun

Note:

Existing service is consolidated with route 110/J into one continuous route every 15 minutes to the beach from NW 42 Ave. Truncated in Doral. Deviated to serve new Jackson West Campus.



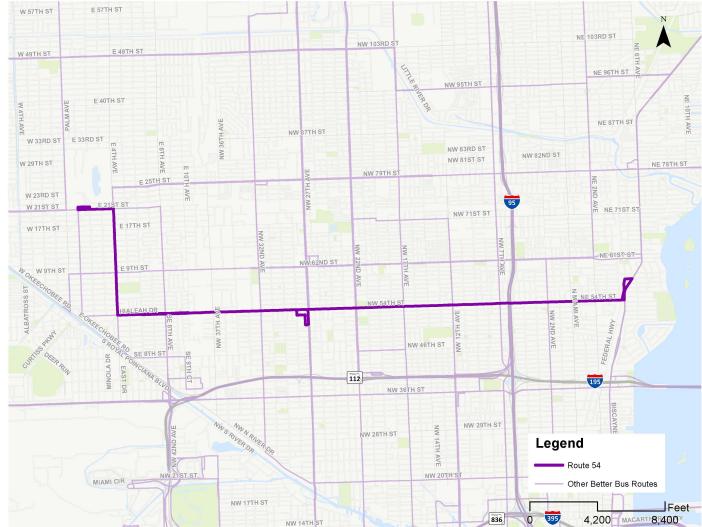
<u>Better Bus Route 54 – Hialeah Station-</u> <u>Bisc Blvd vis 54 St</u>

Key Destinations: Hialeah, Little Haiti, Hialeah and Brownsville Metrorail stations.

	Weekdays	Weekends
Peak Frequency	30	30 Sat 30 Sun
Off Peak Frequency	30	
Span of Service	5:00 AM to 10:00 PM	5:00 AM to 12:00 AM Sat 5:00 AM to 10:00 PM Sun

Note:

Existing Route 54 truncated at Hialeah Station. Better Bus Route 79 covers west end.



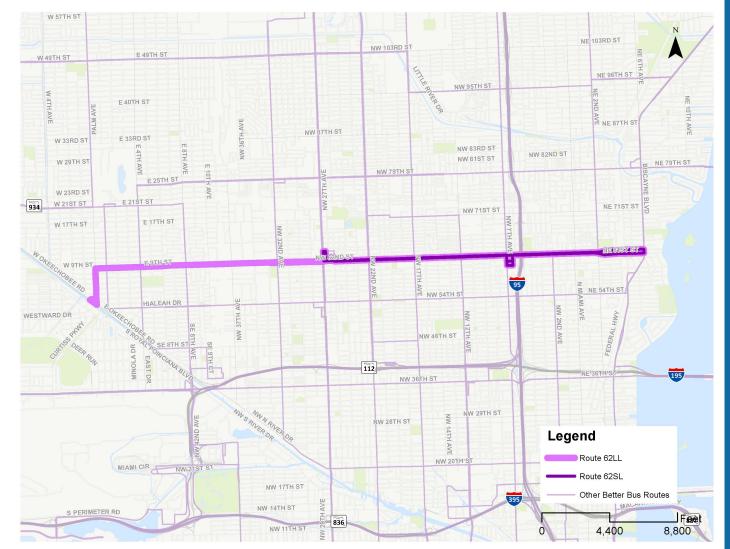
<u>Better Bus Route 62 – Hialeah-Biscayne</u> <u>Blvd via 62 St</u>

Key Destinations: W 3 St & Palm Ave, NE 62 St & Biscayne Blvd, Edmonson Transit Village Metrobus terminal and Park & Ride, Dr. Martin Luther King, Jr. Metrorail station.

	Weekdays	Weekends
Peak Frequency	15/30	15/30 Sat
Off Peak Frequency	15/30	20/40 Sun
Span of Service	4:00 AM to 12:00 AM	5:00 AM to 12:00 AM

Note:

Improved 15 min frequency east of MLK Station.



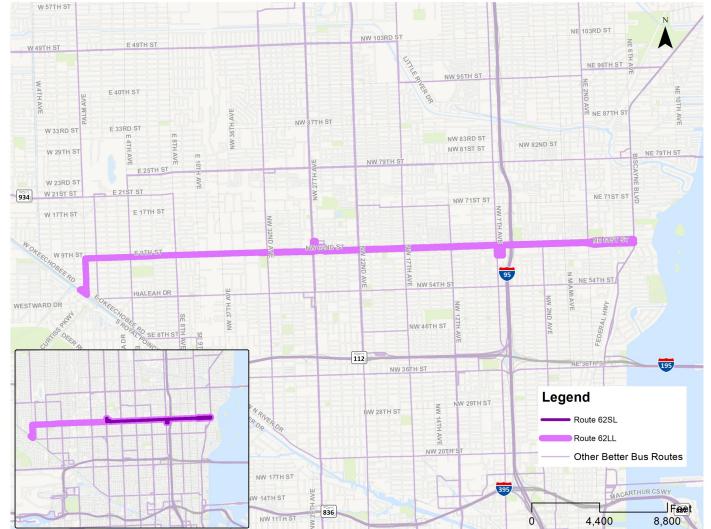
<u>Better Bus Route 62 – Hialeah-Biscayne</u> <u>Blvd via 62 St (LL)</u>

Key Destinations: W 3 St & Palm Ave, NE 62 St & Biscayne Blvd, Edmonson Transit Village Metrobus terminal and Park & Ride, Dr. Martin Luther King, Jr. Metrorail station.

	Weekdays	Weekends
Peak Frequency	30	30 Sat 40 Sun
Off Peak Frequency	30	
Span of Service	4:00 AM to 12:00 AM	5:00 AM to 12:00 AM Sat 6:00 AM to 8:00 PM Sun

Note:

Improved 15 min frequency east of MLK Station.



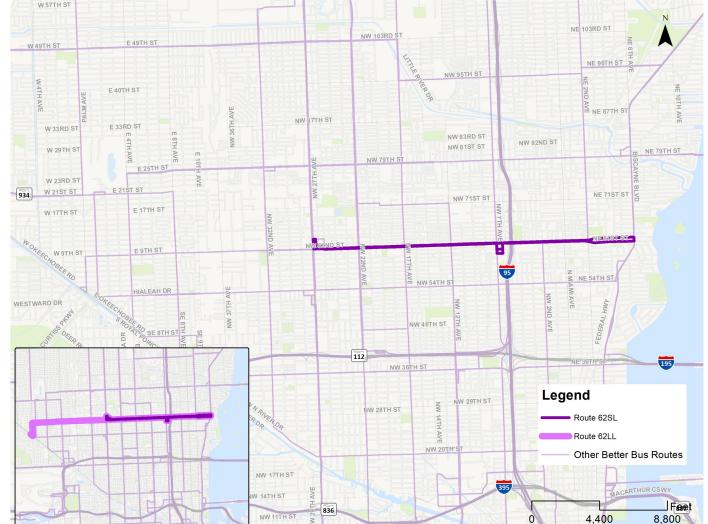
<u>Better Bus Route 62 – Hialeah-Biscayne</u> <u>Blvd via 62 St (SL)</u>

Key Destinations: W 3 St & Palm Ave, NE 62 St & Biscayne Blvd, Edmonson Transit Village Metrobus terminal and Park & Ride, Dr. Martin Luther King, Jr. Metrorail station.

	Weekdays	Weekends
Peak Frequency	30	30 Sat 40 Sun
Off Peak Frequency	30	
Span of Service	4:00 AM to 12:00 AM	5:00 AM to 12:00 AM

Note:

Improved 15 min frequency east of MLK Station.



Better Bus Route 75 – Miami Lakes-

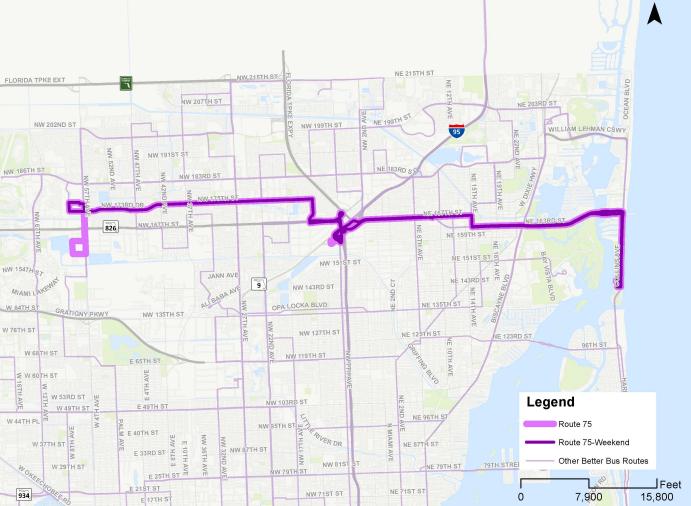
<u>Haulover</u>

Key Destinations: Miami Lakes, Haulover.

	Weekdays	Weekends
Peak Frequency	30	30 Sat 30 Sun
Off Peak Frequency	30	
Span of Service	5:00 AM to 10:00 PM	5:00 AM to 12:00 AM Sat 5:00 AM to 10:00 PM Sun

Note:

Existing Route 75 Streamlined and extended to Haulover. Better Bus Route 76 will provide 60 min service to deviations between NW 199 St/163 St and NW 14 Ave/Mall at 163 St, 7-days. No service to NW 158 St on weekends. No service to FIU Biscayne campus. Route 135 will provide east-west connection to FIU Biscayne.



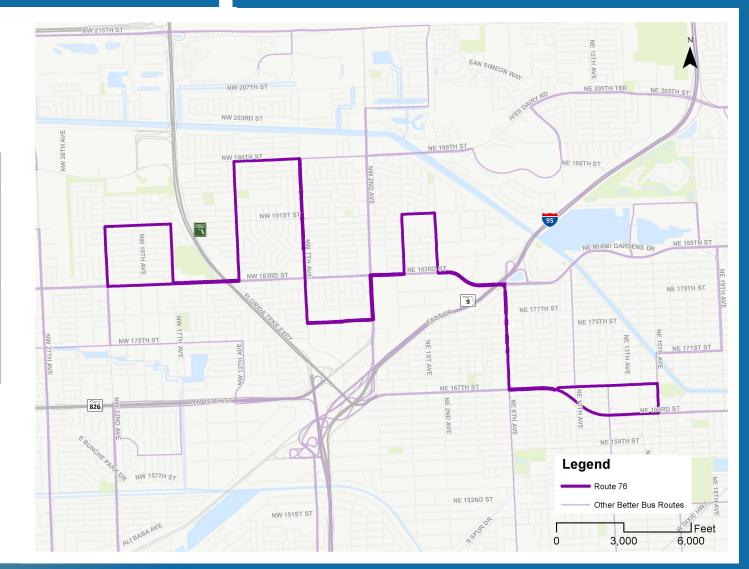
Better Bus Route 76 – Miami Gardens-163 St Mall

Key Destinations: Miami Gardens, NW 199th St and 7 Ave, Mall at 163rd St.

	Weekdays	Weekends
Peak Frequency	60	60 Sat 60 Sun
Off Peak Frequency	60	
Span of Service	6:00 AM to 8:00 PM	8:00 AM to 8:00 PM Sat 7:00 AM to 9:00 PM Sun

Note:

Provides 60 min service to areas routes existing route 17 and 75 will not serve between NW 199 St/163 St and NW 14 Ave/Mall at 163 St, 7-days.

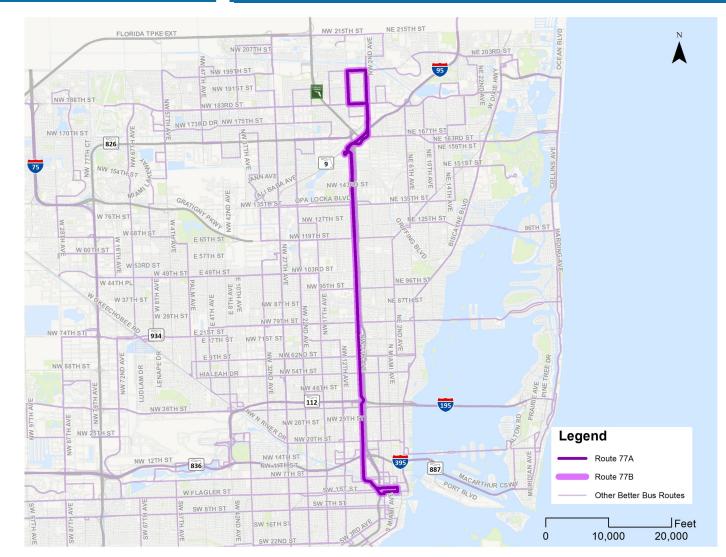


<u>Better Bus Route 77 – Norwood-</u> Downtown via NW 7 Ave

Key Destinations: NW 199 St/NW 7 Ave, Government Center Metrorail and Metromover station, Golden Glades Terminal and Park & Ride, Edmonson Transit Village Metrobus terminal and Park & Ride and Culmer Metrorail station.

	Weekdays	Weekends
Peak Frequency	10/20	15/30 Sat 20/40 Sun
Off Peak Frequency	15/30	
Span of Service	24 hours	24 hours

Note: Frequency increased to offset discontinuation of route 277.



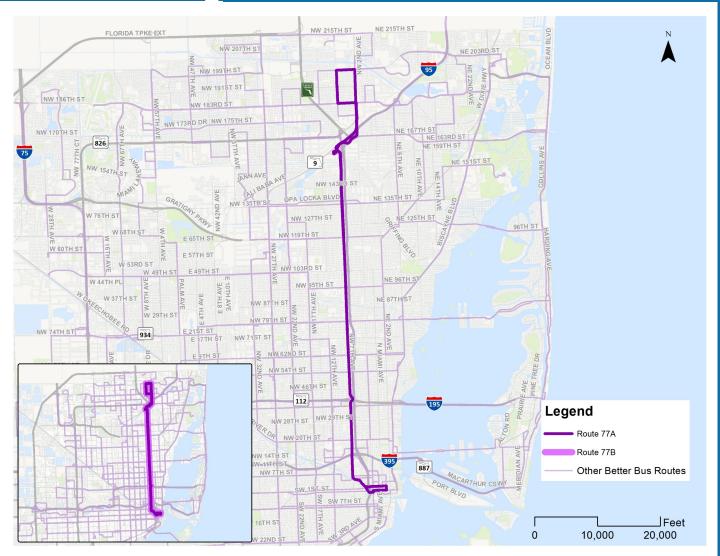
<u>Better Bus Route 77A – Norwood-</u> Downtown via NW 7 Ave

Key Destinations: NW 199 St/NW 7 Ave, Government Center Metrorail and Metromover station, Golden Glades Terminal and Park & Ride, Edmonson Transit Village Metrobus terminal and Park & Ride and Culmer Metrorail station.

	Weekdays	Weekends
Peak Frequency	20	30 Sat
Off Peak Frequency	30	40 Sun
Span of Service	4:00 AM to 12:00 AM	5:00 AM to 12:00 AM Sat 6:00 AM to 8:00 PM Sun

Note:

Frequency increased to offset discontinuation of route 277.

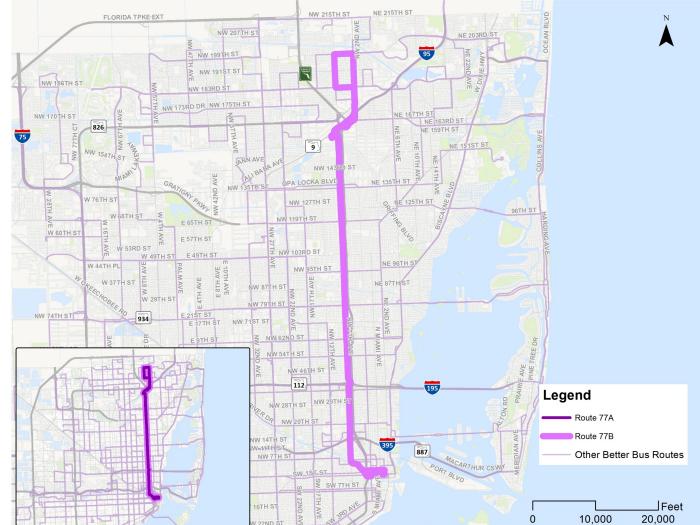


<u>Better Bus Route 77B – Norwood-</u> Downtown via NW 7 Ave

Key Destinations: NW 199 St/NW 7 Ave, Government Center Metrorail and Metromover station, Golden Glades Terminal and Park & Ride, Edmonson Transit Village Metrobus terminal and Park & Ride and Culmer Metrorail station.

	Weekdays	Weekends
Peak Frequency	20	30 Sat 40 Sun
Off Peak Frequency	30	
Span of Service	24 hours	24 hours

Note: Frequency increased to offset discontinuation of route 277.

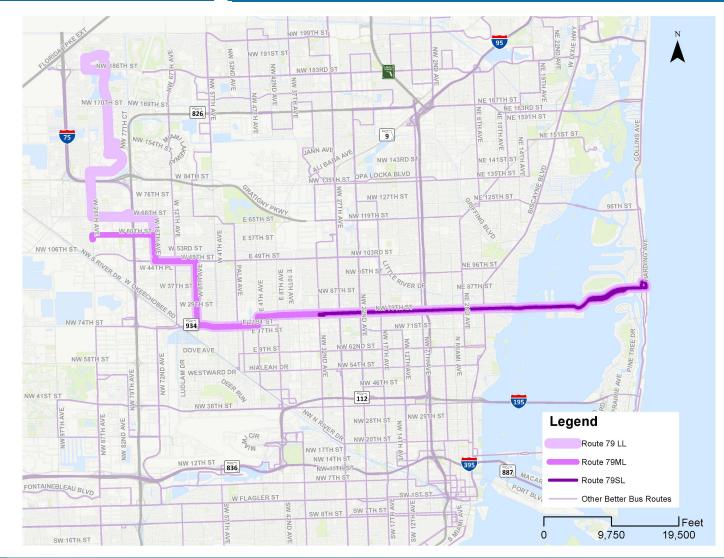


<u>Better Bus Route 79 – Miami Gardens</u> <u>Dr/87 Ave-Miami Beach</u>

Key Destinations: Miami Lakes, Hialeah Gardens, Hialeah, Tri-Rail, and Northside Metrorail stations, 73 St & Collins Ave on Miami Beach.

	Weekdays	Weekends
Peak Frequency	15/30/60	15/30/60 Sat 20/60/60 Sun
Off Peak Frequency	15/30/60	
Span of Service	24 hours	24 hours

Note:



Better Bus Route 79 – Miami Gardens Dr/87 Ave-Miami Beach (LL)

Key Destinations: Miami Lakes, Hialeah Gardens, Hialeah, Tri-Rail, and Northside Metrorail stations, 73 St & Collins Ave on Miami Beach.

	Weekdays	Weekends
Peak Frequency	60	60 Sat 60 Sun
Off Peak Frequency	60	
Span of Service	4:00 AM to 12:00 AM	5:00 AM to 12:00 AM Sat 6:00 AM to 8:00 PM Sun

3774 9 NE 151ST NW 143RD S NE 141ST ST Z V 84TH S1 PA LOCKA BLVD **JF 135TH ST** NW 138TH S **NW 135TH** W 76TH ST ≤ NW 127TH ST 96TH ST W 68TH ST I W 119TH ST W 60TH ST के E 57TH ST W 53RD ST NW 106TH ST NW 103RD ST W 49TH S1 E 49TH ST W 44TH P NW 95 E 8TH AV RIVER W 37TH ST NE 87TH ST NW 87TH ST W 29TH ST NW 79TH ST NW 74TH ST **NW 71ST** 934 DOVE AV W 54TH ST EAH Legend NW 46TH ST 112 Route 79SL NW 28TH ST Route 79ML Route 79 LL NW 17TH ST NW 14TH ST Other Better Bus Routes 887 NW 7TH S PORTF SW 1ST ST R ST SW 7TH ST 9,900 0 SW 16TH

NW 199TH S

NW 183RD S1

NW 175TH

NE 167TH ST

NE 163RD \$ NE 159TH ST

Feet

19,800

NW 191ST ST

W 173RD DR

826

NW 186TH ST

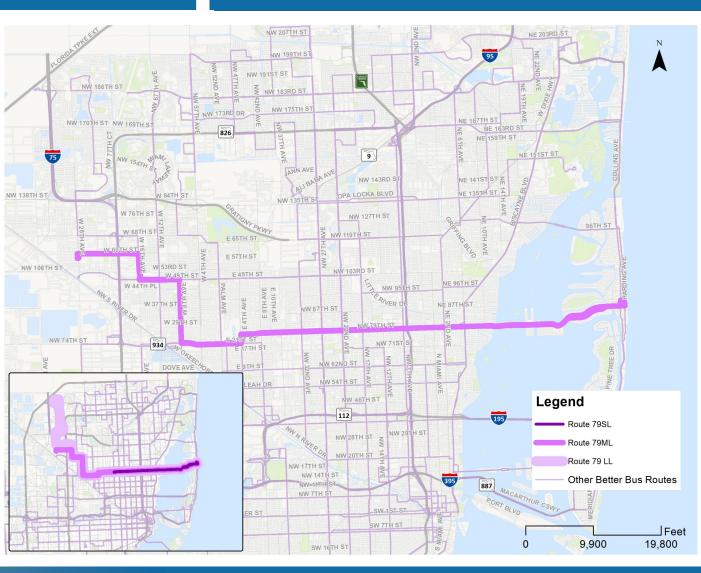
NW 170TH ST NW 169TH S

Note:

<u>Better Bus Route 79 – Hialeah Gardens-</u> <u>Miami Beach (ML)</u>

Key Destinations: Miami Lakes, Hialeah Gardens, Hialeah, Tri-Rail, and Northside Metrorail stations, 73 St & Collins Ave on Miami Beach.

	Weekdays	Weekends
Peak Frequency	30	30 Sat
Off Peak Frequency	30	60 Sun
Span of Service	4:00 AM to 12:00 AM	5:00 AM to 12:00 AM Sat 6:00 AM to 8:00 PM Sun

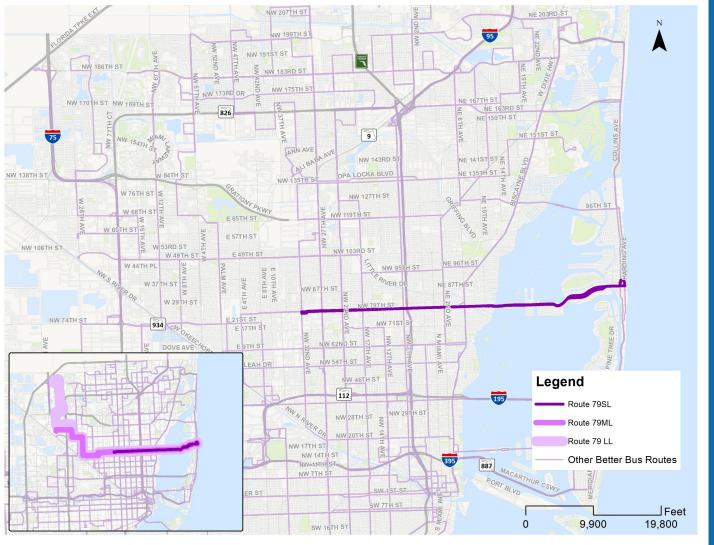


Note:

<u>Better Bus Route 79 – Northside Station-</u> <u>Miami Beach (SL)</u>

Key Destinations: Miami Lakes, Hialeah Gardens, Hialeah, Tri-Rail, and Northside Metrorail stations, 73 St & Collins Ave on Miami Beach.

	Weekdays	Weekends
Peak Frequency	60	60 Sat
Off Peak Frequency	60	60 Sun
Span of Service	4:00 AM to 12:00 AM	5:00 AM to 12:00 AM



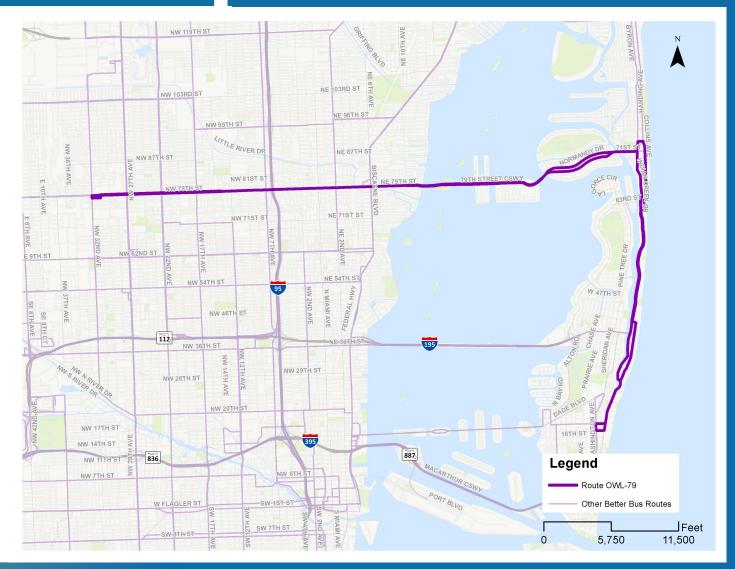
Note:

<u>Better Bus Route 79 OWL – Northside-</u> <u>Miami Beach</u>

Key Destinations: Northside Metrorail station, 73 St & Collins Ave on Miami Beach, South Beach.

	Weekdays	Weekends
Peak Frequency	60	60
Off Peak Frequency	60	
Span of Service	12:00 AM to 4:00 AM	12:00 AM to 5:00 AM

Note: Service to Lincoln Rd overnight.

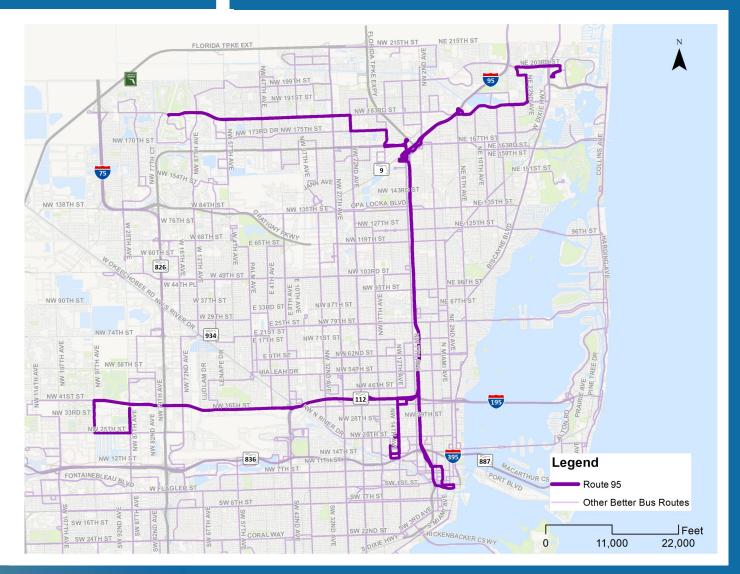


<u>Better Bus Route Peak 95 – I-95 Golden</u> <u>Glades Express</u>

Key Destinations: Golden Glades Park & Ride Lot, Civic Center, Veterans Hospital, Jackson Memorial Hospital, Norwood, Earlington Heights Metrorail station, Downtown Miami, Brickell.

	Weekdays	Weekends
Peak Frequency	5/30	
Off Peak Frequency	No service	
Span of Service	5:30 AM to 9:30 AM; 2:30 PM to 6:15 PM	No service

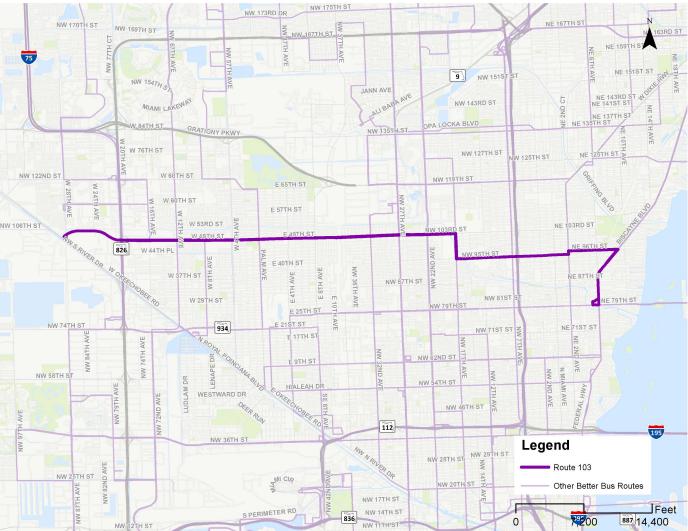
Note: No change from existing Route 95.



<u>Better Bus Route 103 – Hiealeah</u> <u>Gardens-Biscayne Blvd via 49/103 St</u>

Key Destinations: Miami Shores (Biscayne Blvd / NE 79 St.), Hialeah Gardens (NW 87 Ave / 103 St.).

	Weekdays	Weekends
Peak Frequency	30	30 Sat
Off Peak Frequency	30	30 Sun
Span of Service	5:00 AM to 10:00 PM	5:00 AM to 12:00 AM Sat 5:00 AM to 10:00 PM Sun



Note:

Renamed from existing Route 33. No peak service west of Okeechobee Rd.

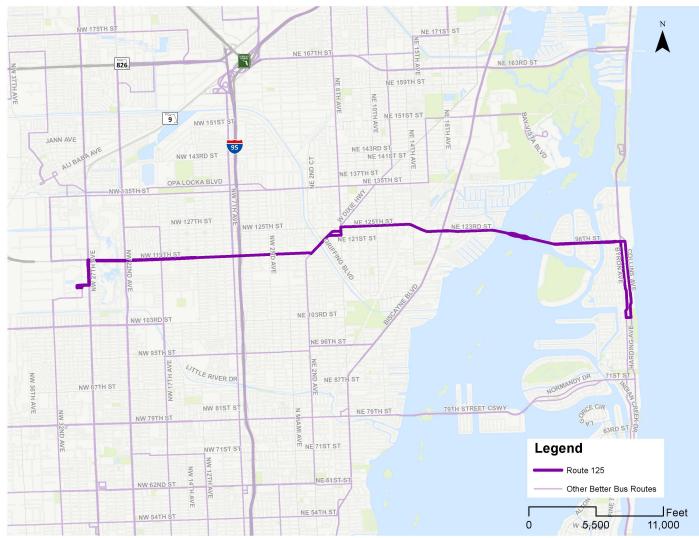
Better Bus Route 125 – MDC North-Surfside

Key Destinations: Miami Dade College North Campus, Bay Harbor Islands, Bal Harbour, Surfside.

	Weekdays	Weekends
Peak Frequency	15	15 Sat 20 Sun
Off Peak Frequency	15	
Span of Service	4:00 AM to 12:00 AM	5:00 AM to 12:00 AM

Note:

Will serve areas currently served by existing route 19 and 107/G. More frequent service along 119 St and service removed from 125 St.



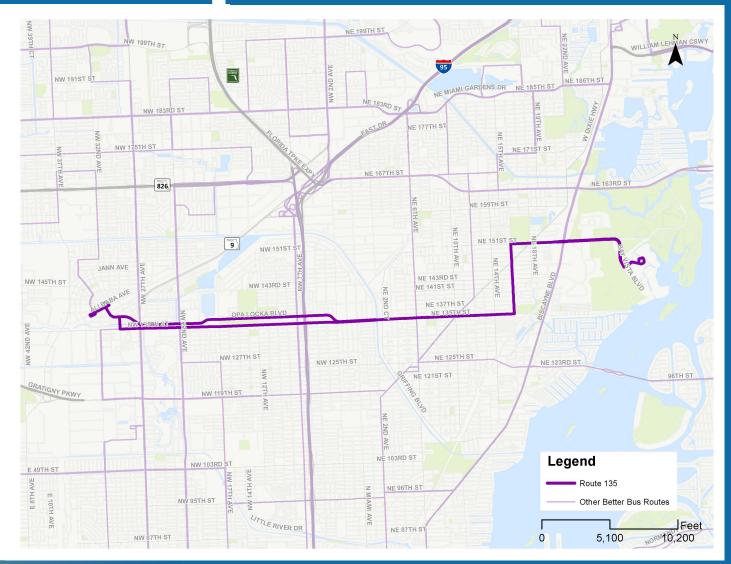
<u>Better Bus Route 135 – Opa-Locka Tri-</u> <u>Rail-FIU Biscayne</u>

Key Destinations: Opa-Locka, FIU Biscayne Bay Campus, Hialeah Metrorail station, Opa-Locka Tri-Rail station.

	Weekdays	Weekends
Peak Frequency	20	30 Sat 30 Sun
Off Peak Frequency	20	
Span of Service	5:00 AM to 10:00 PM	5:00 AM to 12:00 PM

Note:

Increased frequency. Existing Route 135 truncated at Opa-Locka Station and uses NE 16 Ave instead of Biscayne.



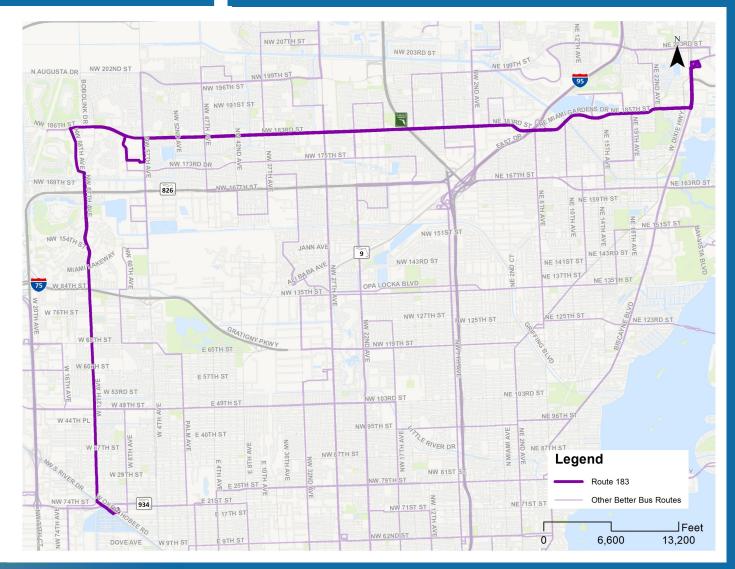
Better Bus Route 183 – Aventura-Okeechobee Station

Key Destinations: Okeechobee Metrorail station, Walmart at Miami Gardens Dr/57 Ave, Miami Gardens, North Miami Beach, Skylake Mall, Aventura Mall.

	Weekdays	Weekends
Peak Frequency	20	30 Sat 30 Sun
Off Peak Frequency	20	
Span of Service	5:00 AM to 11:00 PM	5:00 AM to 12:00 AM

Note:

Existing Route 183 extended to Okeechobee Station and serves a new transfer hub near Walmart at Miami Gardens Dr/57 Ave.



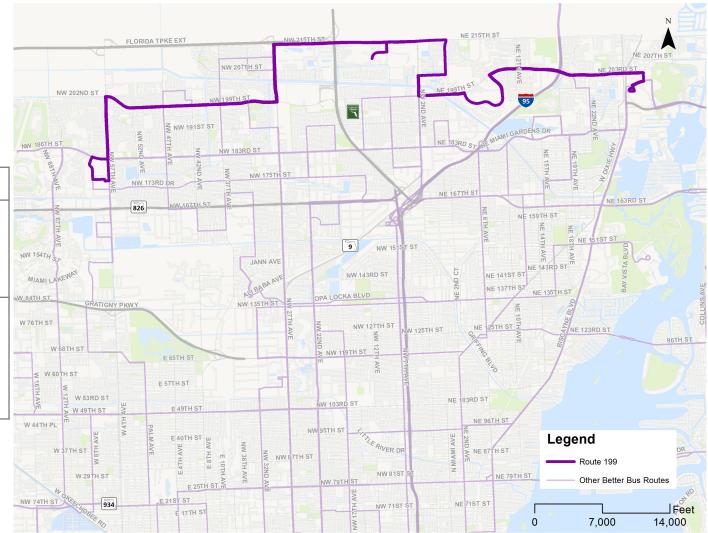
<u>Better Bus Route 199 – NW Dade-</u> Aventura Mall

Key Destinations: Walmart at Miami Gardens Dr/57 Ave, Miami Gardens, Bus Terminal at Aventura Mall.

	Weekdays	Weekends
Peak Frequency	30	30 Sat 30 Sun
Off Peak Frequency	30	
Span of Service	5:00 AM to 10:00 PM	5:00 AM to 12:00 AM Sat 5:00 AM to 10:00 PM Sun

Note:

Renamed from existing Route 99. Truncated at a new transfer hub near Walmart at Miami Gardens Dr/57 Ave.



Better Bus Route 246 OWL

Key Destinations: NE 167 St Terminal, Downtown Miami, Golden Glades Terminal, Allapttah, Santa Clara, Civic Center, Government Center Metrorail and Metromover stations, Downtown Metrobus terminal.

	Weekdays	Weekends
Peak Frequency	No Service	60 Sat 60 Sun
Off Peak Frequency	60	
Span of Service	12:00 AM to 4:10 AM	12:00 AM to 4:10 AM

Note: No change from existing Route 246.

