# Better Bus Network (Urban Core)

The route maps include the following information:

- Key Destinations: list of places/connections served by the respective transit route

- Frequency: buses per hour, listed by peak and off peak and on weekdays and weekend days

- Span of Service: time period of operation on weekdays and weekend days

- Notes: relationship of proposed Better Bus routes to existing routes

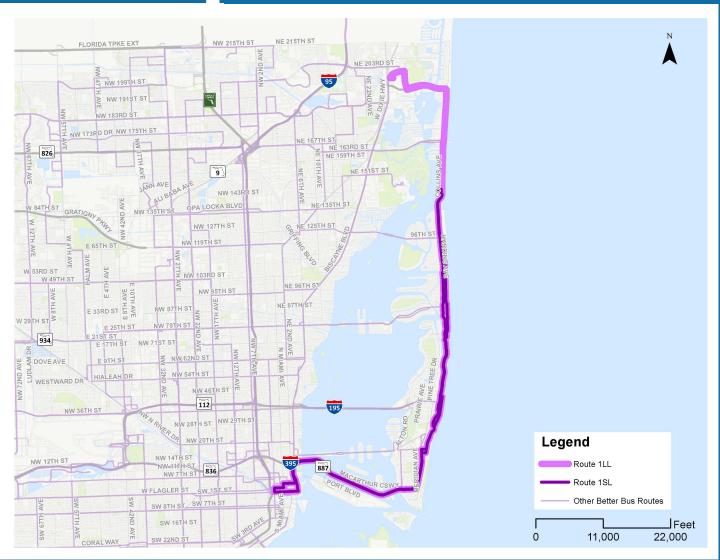
#### <u>Better Bus Route 1 – Downtown to</u> Aventura Mall

Key Destinations: Bus Terminal at Aventura Mall, Downtown Miami, Miami Beach, Government Center Metrorail and Metromover station.

	Weekdays	Weekends
Peak Frequency	7.5/15	7.5/15 Sat 10/30 Sun
Off Peak Frequency	7.5/15	
Span of Service	24 hours	24 hours

#### Note:

Will serve same alignment as existing route 120 except for Omni terminal and stops north of 186 St in Sunny Isles Beach. All day frequency 7.5 min. to Haulover and 15 min. to Aventura.



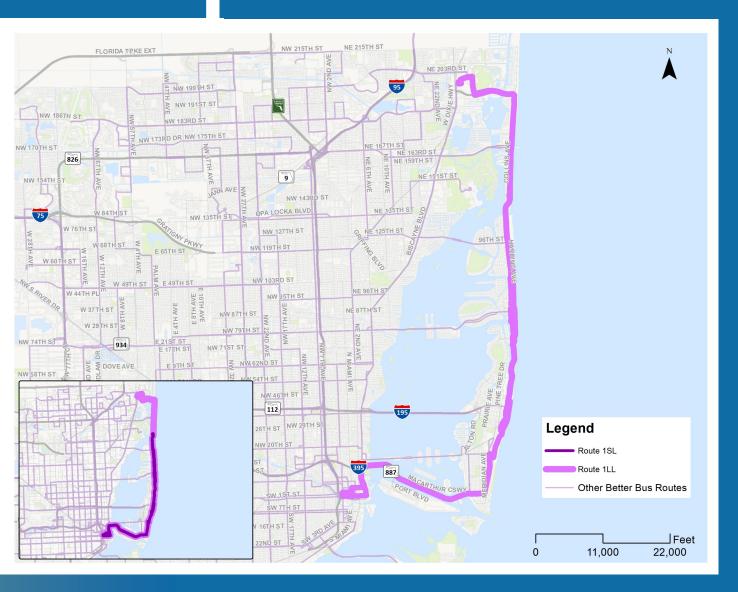
# <u>Better Bus Route 1 – Downtown to</u> <u>Aventura Mall (LL)</u>

Key Destinations: Bus Terminal at Aventura Mall, Downtown Miami, Miami Beach, Government Center Metrorail and Metromover station.

	Weekdays	Weekends
Peak Frequency	15	15 Sat 30 Sun
Off Peak Frequency	15	
Span of Service	24 hours	24 hours

#### Note:

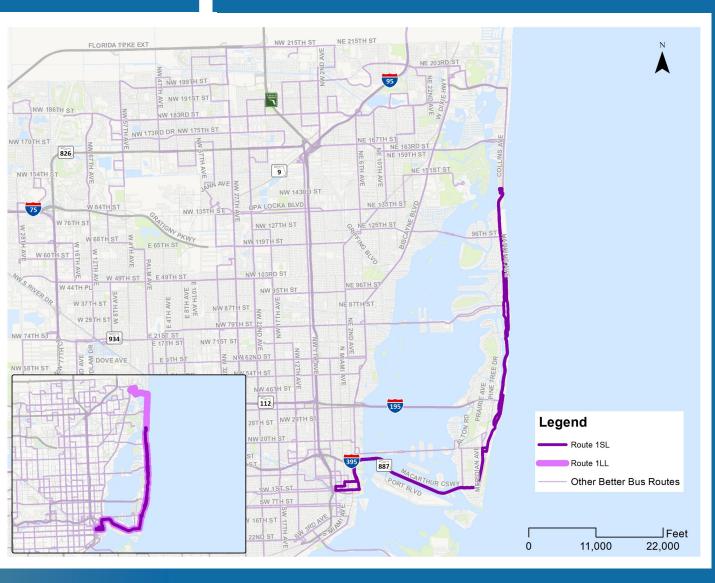
Will serve same alignment as existing route 120 except for Omni terminal and stops north of 186 St in Sunny Isles Beach.



# <u>Better Bus Route 1 – Downtown to</u> <u>Aventura Mall (SL)</u>

Key Destinations: Haulover, Downtown Miami, Miami Beach, Government Center Metrorail and Metromover station.

	Weekdays	Weekends
Peak Frequency	15	15 Sat 15 Sun
Off Peak Frequency	15	
Span of Service	4:00 AM to 12:00 AM	5:00 AM to 12:00 AM



#### Note:

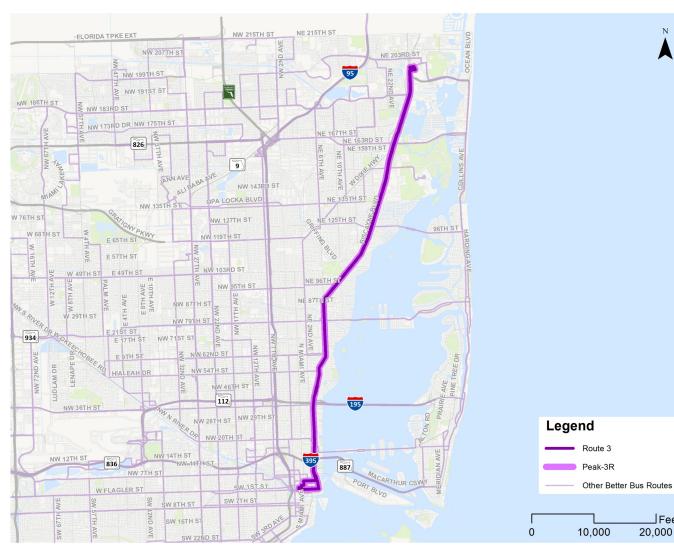
Will serve same alignment as existing route 120 except for Omni terminal.

# Better Bus Route 3 – Aventura-Downtown via Biscayne Blvd

Key Destinations: Bus Terminal at Aventura Mall, Adrienne Arsht Center Metromover station, Downtown Metrobus terminal.

	Weekdays	Weekends
Peak Frequency	15	15 Sat 15 Sun
Off Peak Frequency	15	
Span of Service	24 hours	24 hours

Note: No deviation to Mall at 163 St (transfer to 75).



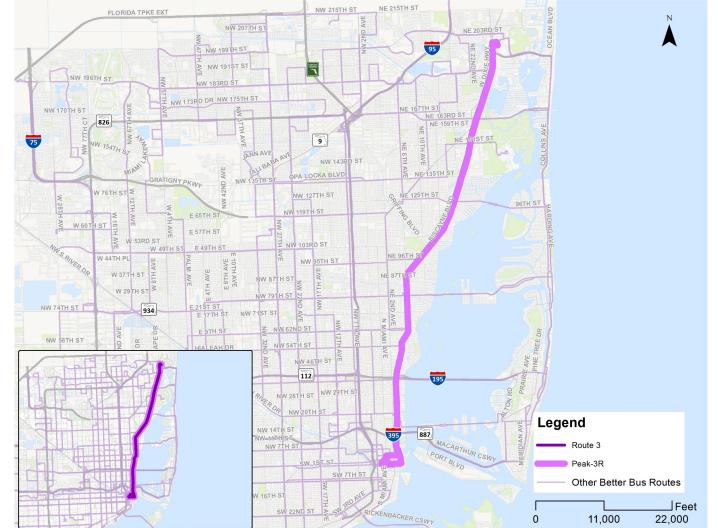
Feet

## <u>Better Bus Route Peak 3R – Aventura-</u> <u>Downtown via Biscayne Blvd</u>

Key Destinations: Bus Terminal at Aventura Mall, Adrienne Arsht Center Metromover station, Downtown Metrobus terminal.

	Weekdays	Weekends
Peak Frequency	20	No service
Off Peak Frequency	No service	
Span of Service	6:00 AM to 9:00 AM; 4:00 PM to 7:00 PM	No service

Note: No deviation to Mall at 163 St (transfer to 75).



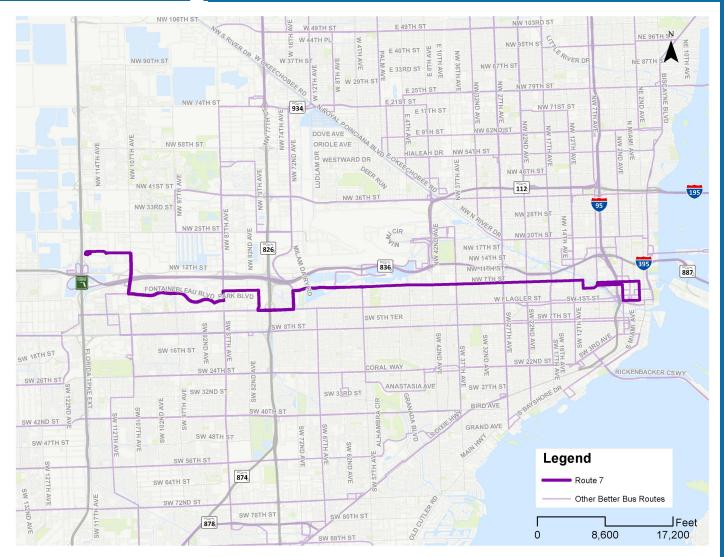
# <u>Better Bus Route 7 – Downtown-Dolphin</u> <u>Mall via 7 St</u>

Key Destinations: Dolphin Mall terminal, MDC Wolfson, Downtown Metrobus terminal, College North Metromover station, Historic Overtown/Lyric Theatre Metrorail station.

	Weekdays	Weekends
Peak Frequency	30	30 Sat
Off Peak Frequency	30	30 Sun
Span of Service	5:00 AM to 12:00 AM	5:00 AM to 12:00 AM Sat 5:00 AM to 10:00 PM Sun

#### Note:

The Better Bus Network will provide increased frequency to Dolphin Mall all day 60 to 30 min. Branch to MIA is eliminated.



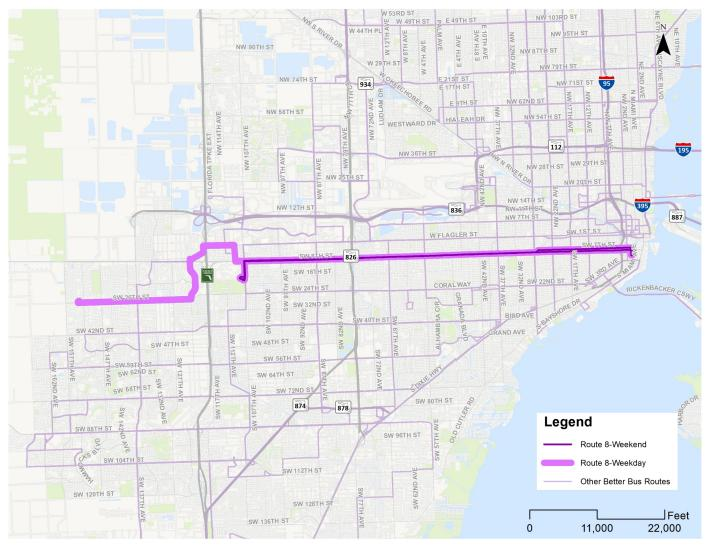
# Better Bus Route 8 – Brickell-FIU-SW 152 Ave/26 St via SW 8 St

Key Destinations: FIU Maidique Campus Metrobus terminal, Brickell Metrorail/ Metromover station.

	Weekdays	Weekends
Peak Frequency	30	30 Sat 30 Sun
Off Peak Frequency	30	
Span of Service	5:00 AM to 12:00 AM	5:00 AM to 12:00 AM Sat 5:00 AM to 10:00 PM Sun

#### Note:

Similar route 24/51 routing on west end. Increased frequency all day to FIU. Branch to Coral Way eliminated. Proposed peak only service to provide 15 min frequency from 82 Ave to Brickell.



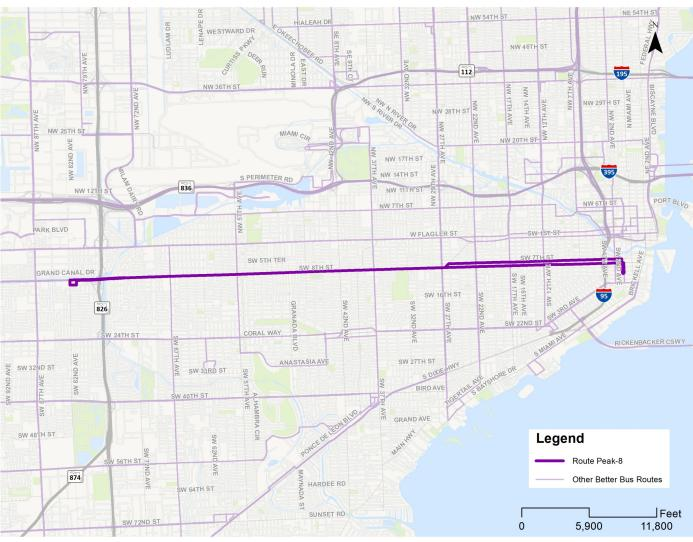
## <u>Better Bus Route Peak 8 – Brickell-</u> Westchester via SW 8 St

Key Destinations: FIU Maidique Campus Metrobus terminal, Brickell Metrorail/ Metromover station.

	Weekdays	Weekends
Peak Frequency	30	No service
Off Peak Frequency	No service	
Span of Service	6:00 AM to 9:00 AM; 4:00 PM to 7:00 PM	No service

#### Note:

Proposed peak only service to provide 15 min frequency from 82 Ave to Brickell.



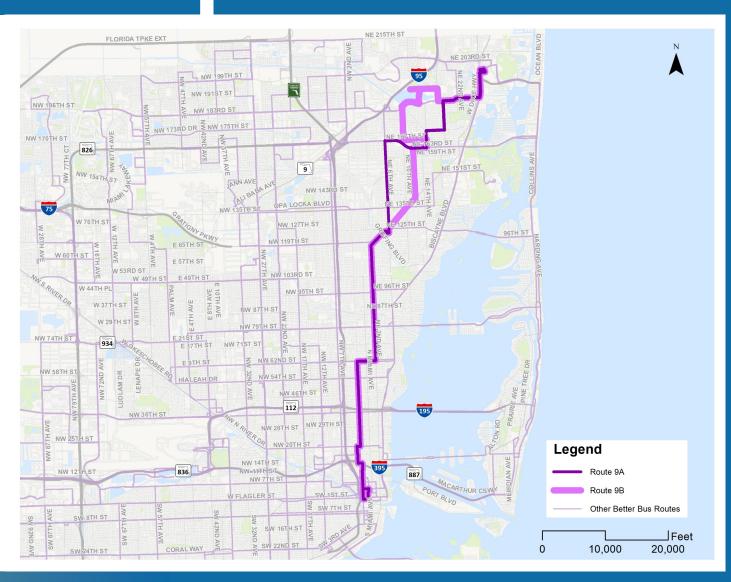
# <u>Better Bus Route 9 – Aventura-Downtown</u> via NE 2 & NW 2 Ave

Key Destinations: Aventura Mall terminal, 167 St Metrobus terminal, Downtown Metrobus terminal.

	Weekdays	Weekends
Peak Frequency	10/20	15/30 Sat 20/40 Sun
Off Peak Frequency	15/30	
Span of Service	4:00 AM to 12:00 AM	5:00 AM to 12:00 AM



Consolidated with routes 2, 10, 19, 210. The route branches on the northern end to cover a larger area and becomes one route at Miami Gardens Dr into Aventura Mall terminal.



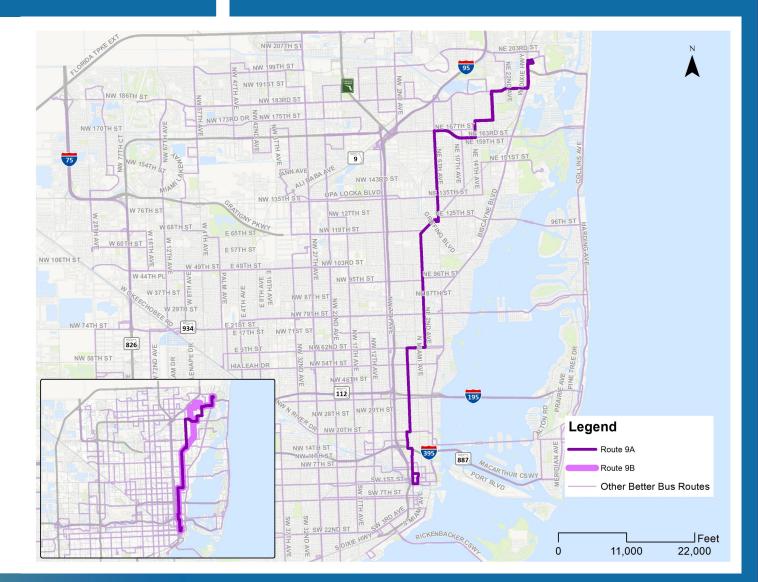
#### Better Bus Route 9A – Aventura-Downtown via NE 2 & NW 2 Ave

Key Destinations: Aventura Mall terminal, 167 St Metrobus terminal, Downtown Metrobus terminal.

	Weekdays	Weekends
Peak Frequency	20	30 Sat 40 Sun
Off Peak Frequency	30	
Span of Service	4:00 AM to 12:00 AM	5:00 AM to 12:00 AM Sat 6:00 AM to 8:00 PM Sun

#### Note:

Consolidated with routes 2, 10, 19, 210. The route branches on the northern end to cover a larger area and becomes one route at Miami Gardens Dr into Aventura Mall terminal.



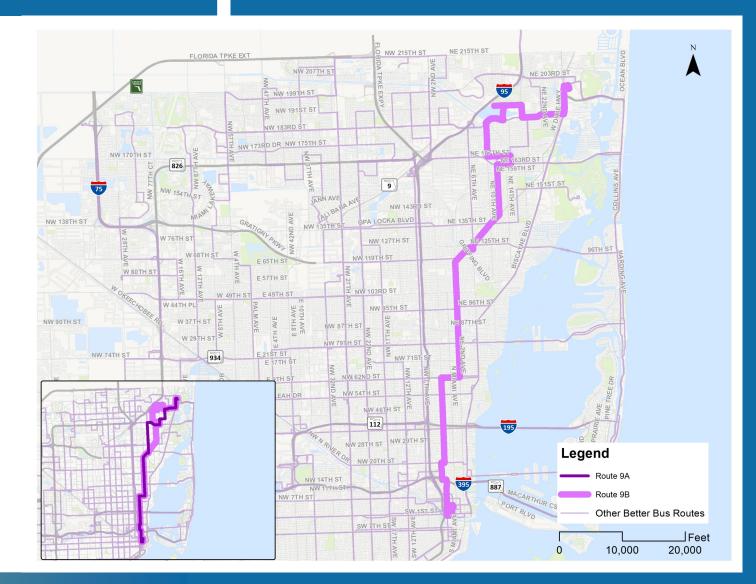
### Better Bus Route 9B – Aventura-Downtown via NE 2 & NW 2 Ave

Key Destinations: Aventura Mall terminal, 167 St Metrobus terminal, Downtown Metrobus terminal.

	Weekdays	Weekends
Peak Frequency	20	30 Sat 40 Sun
Off Peak Frequency	30	
Span of Service	4:00 AM to 12:00 AM	5:00 AM to 12:00 AM

#### Note:

Consolidated with routes 2, 10, 19, 210. The route branches on the northern end to cover a larger area and becomes one route at Miami Gardens Dr into Aventura Mall terminal.



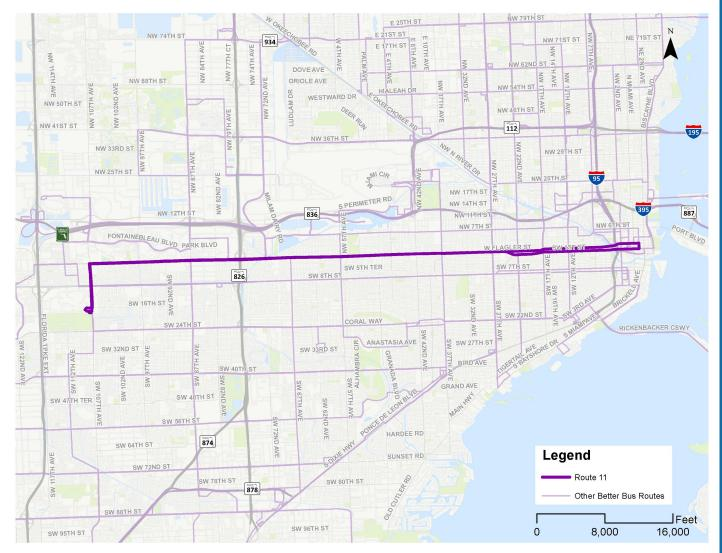
# <u>Better Bus Route 11 – FIU-Downtown via</u> <u>Flagler St</u>

Key Destinations: FIU Maidique Campus, Government Center Metrorail / Metromover station.

	Weekdays	Weekends
Peak Frequency	10	10 Sat 15 Sun
Off Peak Frequency	10	
Span of Service	24 hours	24 hours

#### Note:

More frequent service all day to FIU from 20/40 min to 10 min. No short-turn at Mall of Americas.



Better Bus Route 12 – Northside-Vizcaya

Key Destinations: Northside Metrorail station, Allapattah Metrorail station, Santa Clara Metrorail station, Civic Center Metrorail station, Vizcaya Metrorail station.

	Weekdays	Weekends
Peak Frequency	15	15 Sat 20 Sun
Off Peak Frequency	15	
Span of Service	4:00 AM to 12:00 AM	5:00 AM to 12:00 AM

#### V 37TH ST NE 87TH S NW 87TH ST 12TH AVE E 33RD ST 3 NW 81ST S TET CSWY W 29TH ST NE 79TH ST NW 79TH S W 23RD ST W 21ST ST E 21ST ST 934 NE 71ST ST NW 71ST ST W 17TH ST E 17TH ST **NW 62ND** 9TH ST DOVEAVE NE 54TH S NW 54TH ST ALEAH DR WESTWARD DR NW 46TH ST 112 195 NW 36TH 5 NW 29TH ST NW 28TH ST 95 NW 21 NW 201 NW 17TH ST 395 NW 14TH ST S PERIMETER RE NW 12TH ST 887 NW 11TH'S 836 NW 7TH ST NW 6TH S W FLAGLER ST SW 7 SW 5TH TER SW 8TH ST MS MS 17TH AVE SW 16TH ST Legend Route 12 SW 22NE SW 24TH ST Other Better Bus Routes Feet ANASTASIA AVE SW 27TH ST SW 33RD ST 0 5,600 11,200

#### Note:

Existing Route 12 truncated at Vizcaya Station. Better Bus Route 17 will serve Mercy Hospital.

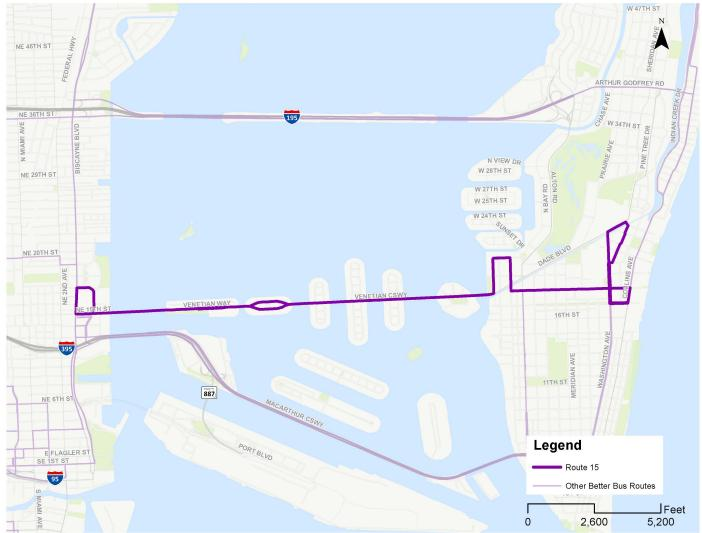
# Better Bus Route 15 via Venetian Causeway

Key Destinations: Miami Beach, Adrienne Arsht Center Metromover station / Omni Metrobus terminal

	Weekdays	Weekends
Peak Frequency	30	30 Sat 30 Sun
Off Peak Frequency	30	
Span of Service	5:00 AM to 12:00 AM	5:00 AM to 12:00 AM Sat 5:00 AM to 10:00 PM Sun

#### Note:

Renamed from existing Route 101. Extended to Washington Ave/Dade Blvd. 30 min all day service.



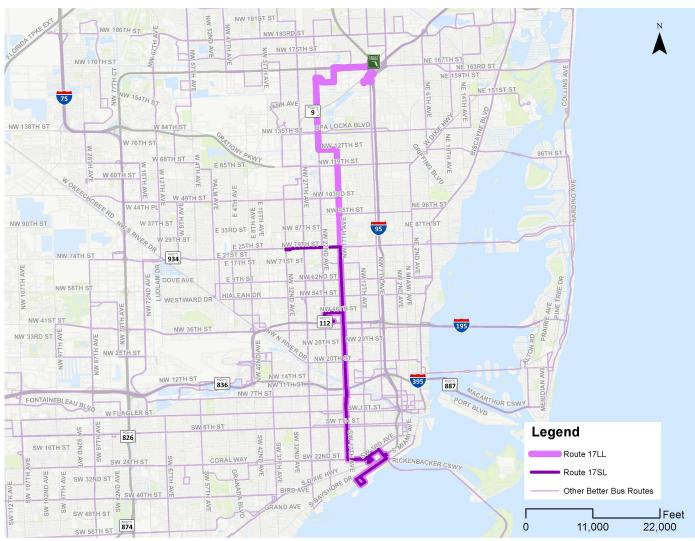
# <u>Better Bus Route 17 – Golden Glades-</u> <u>Mercy Hospital</u>

Key Destinations: Golden Glades, Vizcaya Metrorail station, Earlington Heights Metrorail station, Mercy Hospital

	Weekdays	Weekends
Peak Frequency	15/30	15/30 Sat 20/40 Sun
Off Peak Frequency	15/30	
Span of Service	4:00 AM to 12:00 AM	5:00 AM to 12:00 AM Sat 6:00 AM to 8:00 PM Sun

#### Note:

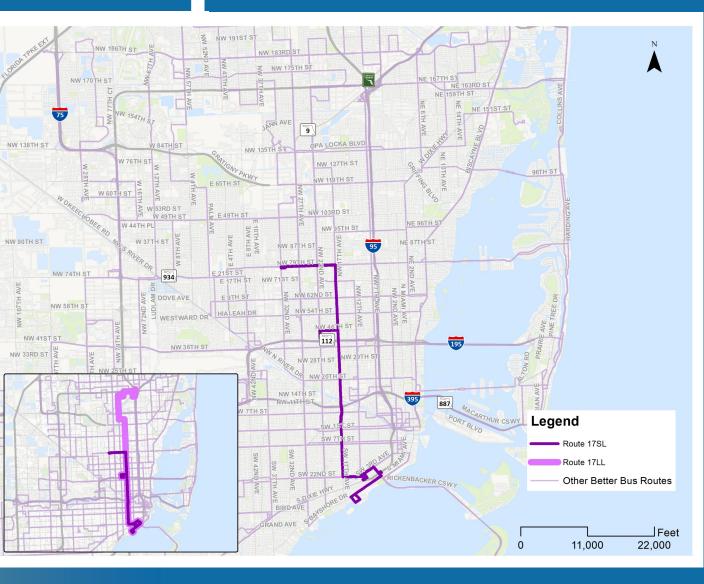
Existing Route 17 extended to Mercy Hospital and truncated at Golden Glades. No short-turn to NW 7 Ave at 95 St.



# <u>Better Bus Route 17 – Golden Glades-</u> <u>Mercy Hospital (SL)</u>

Key Destinations: Golden Glades, Vizcaya Metrorail station, Earlington Heights Metrorail station.

	Weekdays	Weekends
Peak Frequency	30	30 Sat 40 Sun
Off Peak Frequency	30	
Span of Service	4:00 AM to 12:00 AM	5:00 AM to 12:00 AM Sat 6:00 AM to 8:00 PM Sun



#### Note:

Existing Route 17 extended to Mercy Hospital and truncated at Golden Glades. No short-turn at NW 95 St.

# <u>Better Bus Route 17 – Golden Glades-</u> <u>Mercy Hospital (LL)</u>

Key Destinations: Golden Glades, Vizcaya Metrorail station, Earlington Heights Metrorail station.

	Weekdays	Weekends
Peak Frequency	30	30 Sat 40 Sun
Off Peak Frequency	30	
Span of Service	4:00 AM to 12:00 AM	5:00 AM to 12:00 AM Sat 5:00 AM to 12:00 AM Sun

#### NW 183RD S NW 170TH ST NE 163RD S PA LOCKA BLVI NW 138TH ST NW 135TH ST W 76TH ST NW-127TH ST 96TH ST NW 119TH ST W 60TH ST o ≥ w 53RD ST NW 103RD ST W 49TH ST NE 96TH N 44TH PL NW 95TH ST E 8TH AVE NW 90TH ST W 37TH ST NE 87TH ST NW 87TH ST Z 95 NW 74TH ST 934 E 17TH ST NW NW 62ND S DOVE AVE E 9TH S NW 58TH S WESTWARD DR HIALEAH DE NW 46TH ST NW 41ST ST 112 195 NW 36TH ST NW 33RD ST NW 29TH NW 28TH ST NW 20TH S NW 14TH ST 887 Legend UR CSW SW 7TH Route 17SL Route 17LL RICKENBACKER CSWY Other Better Bus Routes AND AVI Feet 11,000 0 22,000

#### Note:

Existing Route 17 extended to Mercy Hospital and truncated at Golden Glades. No short-turn at NW 95 St.

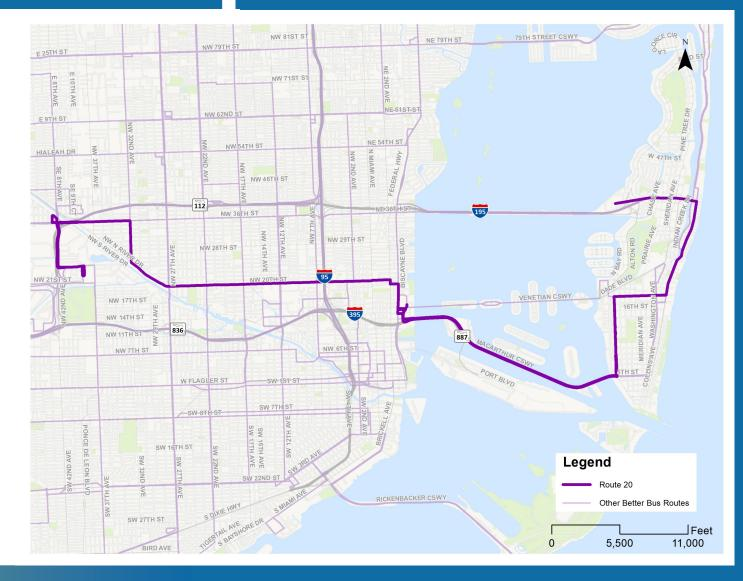
# <u>Better Bus Route 20 – Airport-Miami</u> <u>Beach</u>

Key Destinations: Miami Beach, Adrienne Arsht Center Metromover station / Omni Metrobus terminal, Miami International Airport.

•	Weekdays	Weekends
Peak Frequency	15	15 Sat
Off Peak Frequency	15	20 Sun
Span of Service	4:00 AM to 12:00 AM	5:00 AM to 12:00 AM

#### Note:

New route from MIA to Miami Beach. Route mimics routes 119/S and 32 with an extension to MIA. 15 min frequency all day.

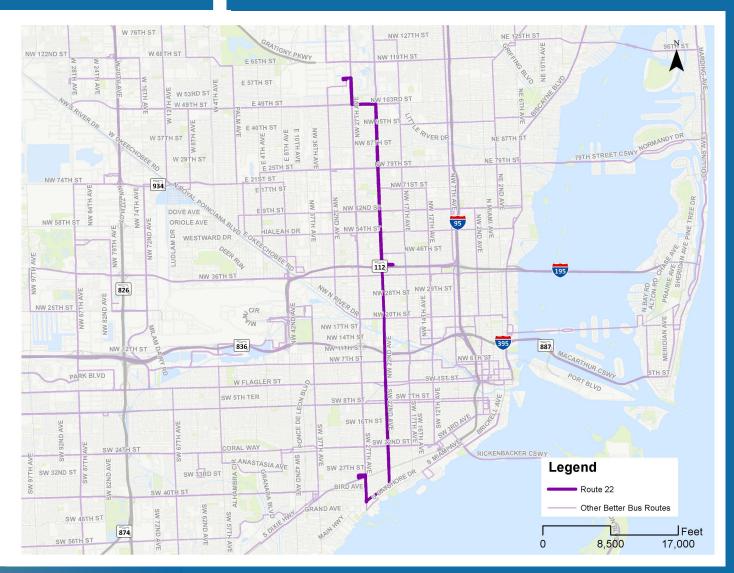


# Better Bus Route 22 – MDC North-Coconut Grove

Key Destinations: Miami-Dade College North, Earlington Heights Metrorail station, Coconut Grove Metrorail station.

	Weekdays	Weekends
Peak Frequency	30	30 Sat 30 Sun
Off Peak Frequency	30	
Span of Service	5:00 AM to 11:00 PM	5:00 AM to 12:00 AM Sat 5:00 AM to 10:00 PM Sun

Note: Existing Route 22 truncated at MDC North.



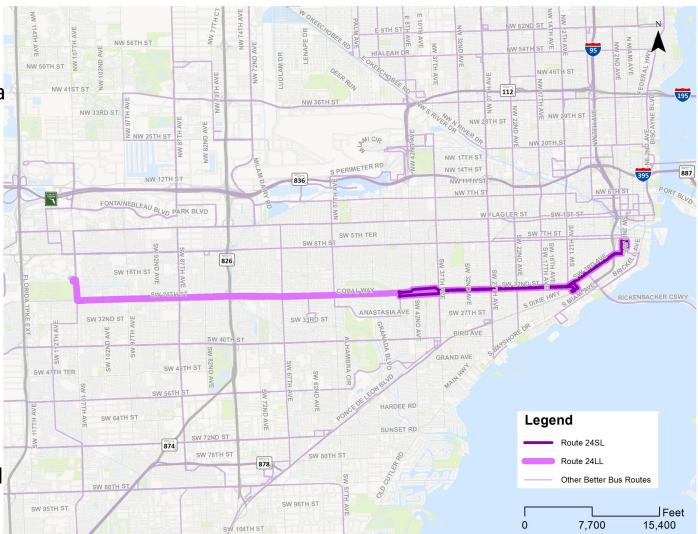
#### **Better Bus Route 24 – Brickell to FIU**

Key Destinations: Brickell Metrorail / Metromover station, Coral Gables, FIU Maidique Campus Metrobus terminal, Vizcaya Metrorail station.

	Weekdays	Weekends
Peak Frequency	15/30	15/30 Sat 20/40 Sun
Off Peak Frequency	15/30	
Span of Service	4:00 AM to 12:00 AM	5:00 AM to 12:00 AM

#### Note:

West end of existing Route 24 truncated at FIU. New short-turn to 42 Ave with 15 min all day service. Route 8 serves areas west of SW 122 Ave on weekdays.



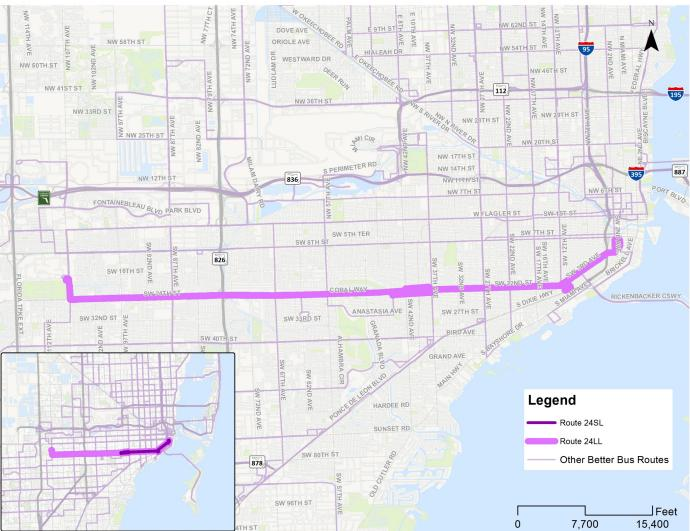
# **Better Bus Route 24 - Brickell to FIU (LL)**

Key Destinations: Brickell Metrorail / Metromover station, Coral Gables, FIU Maidique Campus Metrobus terminal, Vizcaya Metrorail station.

	Weekdays	Weekends
Peak Frequency	30	30 Sat 40 Sun
Off Peak Frequency	30	
Span of Service	4:00 AM to 12:00 AM	5:00 AM to 12:00 AM Sat 6:00 AM to 8:00 PM Sun

#### Note:

West end of existing Route 24 truncated at FIU. New short-turn to 42 Ave with 15 min all day service. Route 8 serves areas west of SW 122 Ave on weekdays.



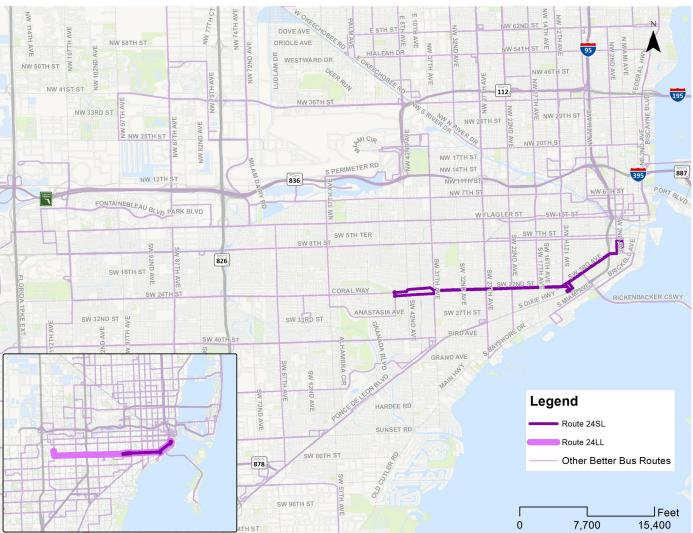
# Better Bus Route 24 - Brickell to Coral Gables (SL)

Key Destinations: Brickell Metrorail / Metromover station, Coral Gables, Vizcaya Metrorail station.

	Weekdays	Weekends
Peak Frequency	30	30 Sat 40 Sun
Off Peak Frequency	30	
Span of Service	4:00 AM to 12:00 AM	5:00 AM to 12:00 AM

#### Note:

West end of existing Route 24 truncated at FIU. New short-turn to 42 Ave with 15 min all day service. Route 8 serves areas west of SW 122 Ave on weekdays.



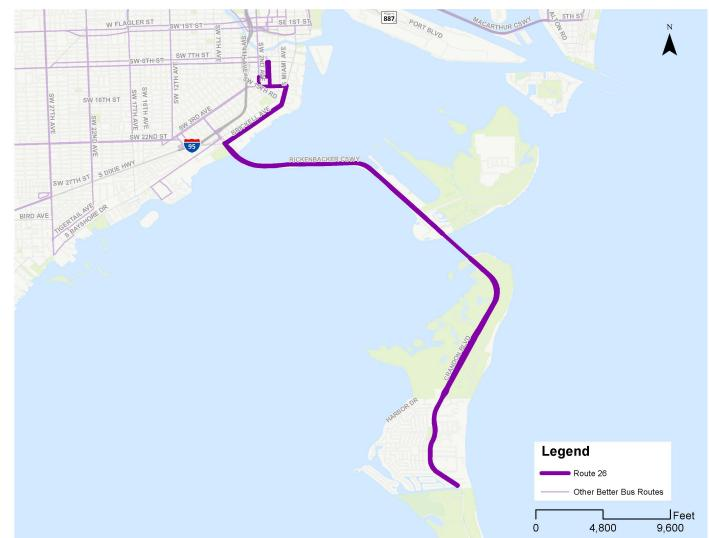
# <u>Better Bus Route 26 – Brickell Station-</u> <u>Key Biscayne</u>

Key Destinations: Brickell Metrorail / Metromover station, Key Biscayne.

	Weekdays	Weekends
Peak Frequency	10	30 Sat 30 Sun
Off Peak Frequency	30	
Span of Service	5:00 AM to 12:00 AM	5:00 AM to 12:00 AM Sat 5:00 AM to 10:00 PM Sun

Note:

Renamed from existing Route 102. The Harbor Dr. Branch is eliminated.



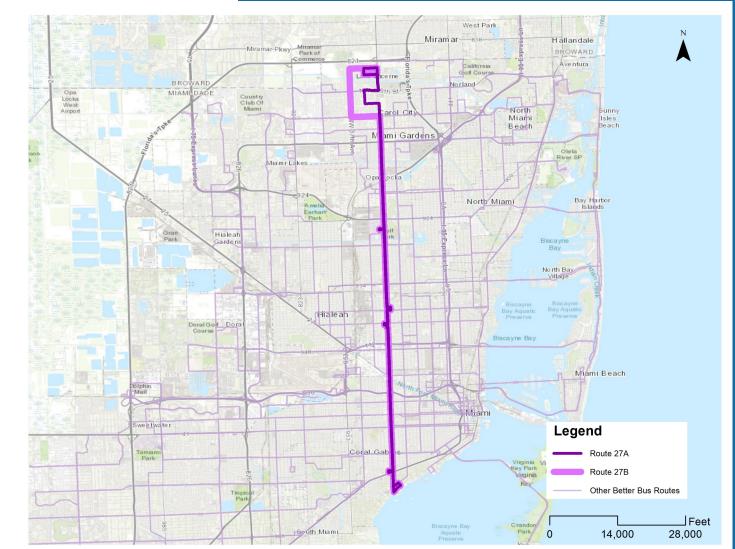
### Better Bus Route 27– Coconut Grove-Calder via NW 27 Ave

Key Destinations: Miami Gardens, Coconut Grove Metrorail station, Dr Martin Luther King, Jr. Metrorail station, Brownsville Metrorail station.

	Weekdays	Weekends
Peak Frequency	10/20	15/30 Sat 20/40 Sun
Off Peak Frequency	15/30	
Span of Service	24 hours	24 hours

#### Note:

Extension to Coconut Grove and minor routing modification on north end.

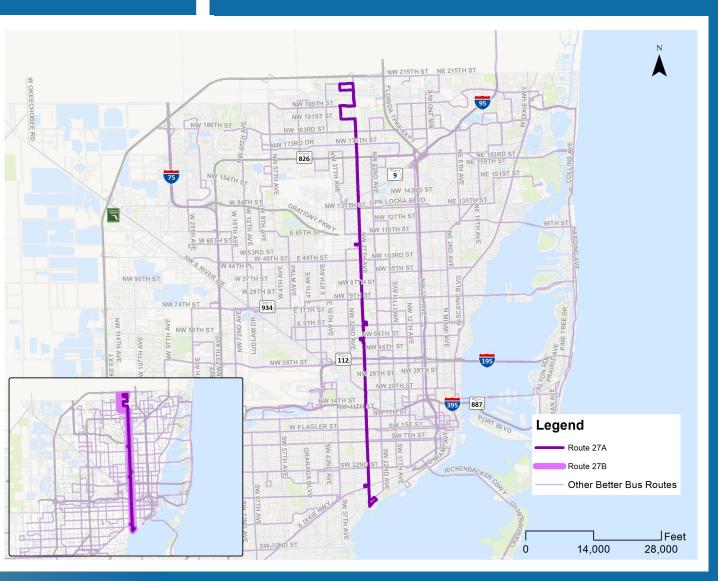


# Better Bus Route 27A- Coconut Grove-

# Calder via NW 27 Ave

Key Destinations: Miami Gardens, Coconut Grove Metrorail station, Dr Martin Luther King, Jr. Metrorail station, Brownsville Metrorail station.

	Weekdays	Weekends
Peak Frequency	20	30 Sat
Off Peak Frequency	30	40 Sun
Span of Service	4:00 AM to 12:00 AM	5:00 AM to 12:00 AM Sat 6:00 AM to 10:00 PM Sun



#### Note:

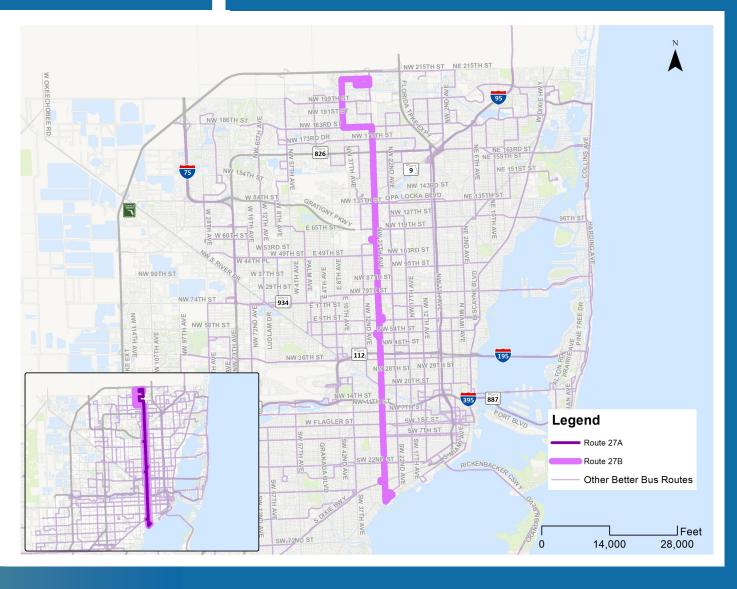
Extension to Coconut Grove and minor routing modification on north end.

# Better Bus Route 27B- Coconut Grove-

# Calder via NW 27 Ave

Key Destinations: Miami Gardens, Coconut Grove Metrorail station, Dr Martin Luther King, Jr. Metrorail station, Brownsville Metrorail station.

	Weekdays	Weekends
Peak Frequency	20	30 Sat 40 Sun
Off Peak Frequency	30	
Span of Service	24 hours	24 hours



#### Note:

Extension to Coconut Grove and minor routing modification on north end.

# Better Bus Route 32 – Miami Gardens-**Earlington Heights**

Key Destinations: Miami Gardens, Opalocka Tri-Rail station, Santa Clara Metrorail station, Earlington Heights Metrorail station.

	Weekdays	Weekends
Peak Frequency	30	30 Sat
Off Peak Frequency	30	30 Sun
Span of Service	5:00 AM to 11:00 PM	5:00 AM to 12:00 AM Sat 5:00 AM to 10:00 PM Sun

#### NW 175TH S NW 173R NE 167TH ST NW 170TH ST NW 169TH ST NE 163RD ST 826 NE 159TH ST NE 151ST ST 75 Ĩ NW 151ST ST 1A NE 143RD ST NW 143RD S NE 135TH ST NW 138TH ST I OCKA BLVD W 84TH OPA NW 135TH ST W 76TH ST NW 127TH ST NE 125TH ST NW 122ND ST W 68TH S NW 119TH ST E 65TH ST 8 ¥ W 60TH ST ≲ E 57TH ST NW 106TH ST NW 103RD ST E 49TH S W 49TH ST NE 96TH S W 44TH PL NW 95TH ST E 40TH ST NW 90TH ST W 37TH ST NE 87TH S NW 87TH ST 79TH STREET CSW W 29TH ST W 79TH ST E 25TH ST NW 71ST 21ST ST NW 74TH S 934 E 17TH S 74TH E 9TH ST DOVE AVE NW 58TH ST ORIOLE AVE W 54TH ST HALEAH DE WESTWARD DR Legend NW 46TH ST NW 41ST ST 112 Route 32 NW 36TH ST Other Better Bus Routes NW 33RD ST NW 28TH ST NW 29TH ST NW 25TH ST SCIR NW 20TH 0 8,700

FLORIDA TPKE EXT

NW 202ND S

NW 186TH ST

NW 178TH ST

NW 215TH ST

NW 207TH ST

NW 183RD ST

NW 199TH ST

NW 191ST S

NE 215TH ST

95

Feel

17,400

#### Note:

Existing Route 32 truncated at Earlington Heights Station. Route 20 serves portions south of 36 St.

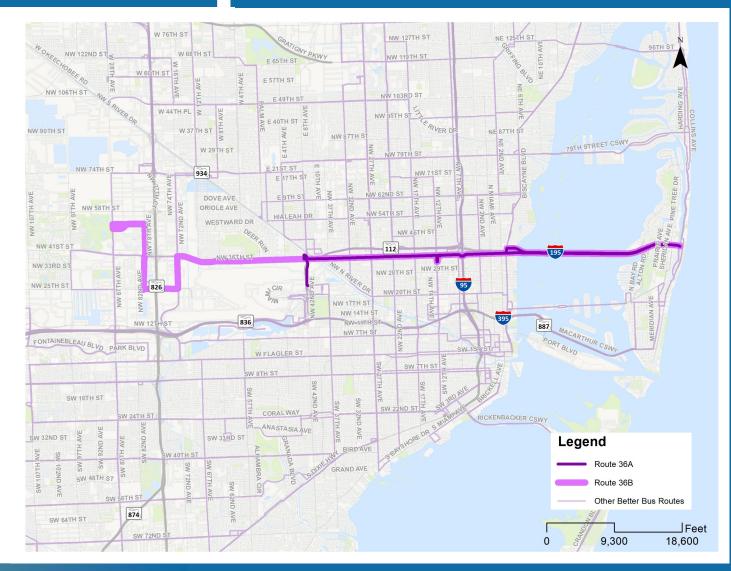
# <u>Better Bus Route 36 – Miami Beach-</u> <u>Airport/Doral</u>

Key Destinations: Miami International Airport, Downtown Doral, Allapattah Metrorail station, Miami Beach.

	Weekdays	Weekends
Peak Frequency	15/30	30 Sat 20/40 Sun
Off Peak Frequency	15/30	
Span of Service	4:00 AM to 12:00 AM	5:00 AM to 12:00 AM

#### Note:

Existing service is consolidated with route 110/J into one continuous route every 15 minutes to the beach from NW 42 Ave. Truncated in Doral. Deviated to serve new Jackson West Campus.



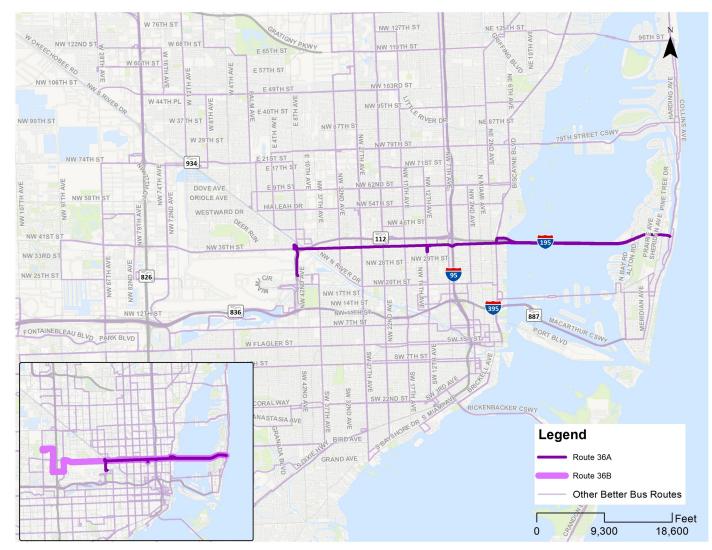
# <u>Better Bus Route 36A – Miami Beach-</u> <u>Airport/Doral</u>

Key Destinations: Miami International Airport, Downtown Doral, Allapattah Metrorail station, Miami Beach.

	Weekdays	Weekends
Peak Frequency	30	30 Sat 40 Sun
Off Peak Frequency	30	
Span of Service	4:00 AM to 12:00 AM	5:00 AM to 12:00 AM

#### Note:

Existing service is consolidated with route 110/J into one continuous route every 15 minutes to the beach from NW 42 Ave. Truncated in Doral. Deviated to serve new Jackson West Campus.



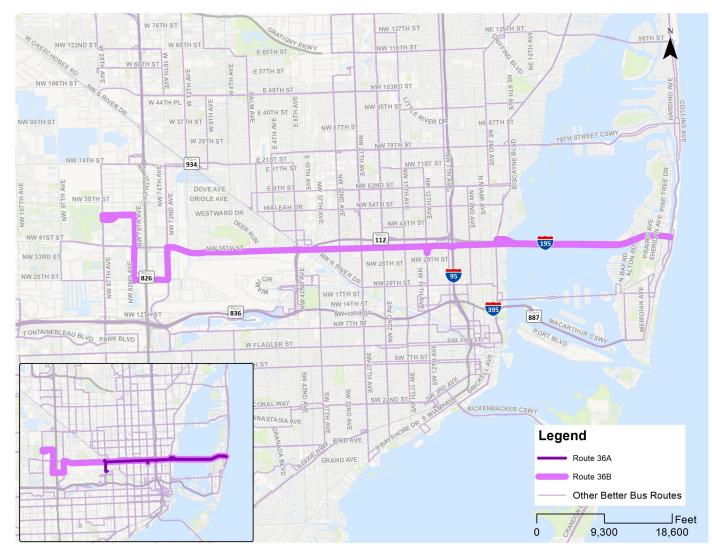
# Better Bus Route 36B – Miami Beach-Airport/Doral

Key Destinations: Downtown Doral, Allapattah Metrorail station, Miami Beach.

	Weekdays	Weekends
Peak Frequency	30	30 Sat 40 Sun
Off Peak Frequency	30	
Span of Service	4:00 AM to 12:00 AM	5:00 AM to 12:00 AM Sat 6:00 AM to 8:00 PM Sun

#### Note:

Existing service is consolidated with route 110/J into one continuous route every 15 minutes to the beach from NW 42 Ave. Truncated in Doral. Deviated to serve new Jackson West Campus.

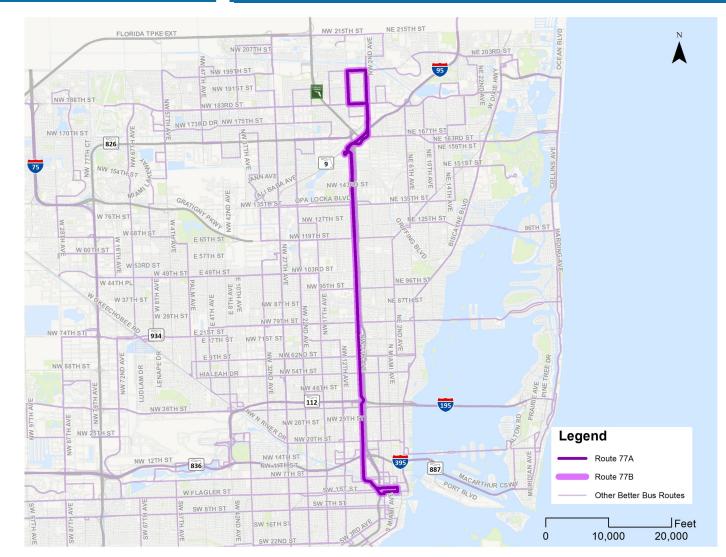


#### <u>Better Bus Route 77 – Norwood-</u> Downtown via NW 7 Ave

Key Destinations: NW 199 St/NW 7 Ave, Government Center Metrorail and Metromover station, Golden Glades Terminal and Park & Ride, Edmonson Transit Village Metrobus terminal and Park & Ride and Culmer Metrorail station.

	Weekdays	Weekends
Peak Frequency	10/20	15/30 Sat 20/40 Sun
Off Peak Frequency	15/30	
Span of Service	24 hours	24 hours

Note: Frequency increased to offset discontinuation of route 277.



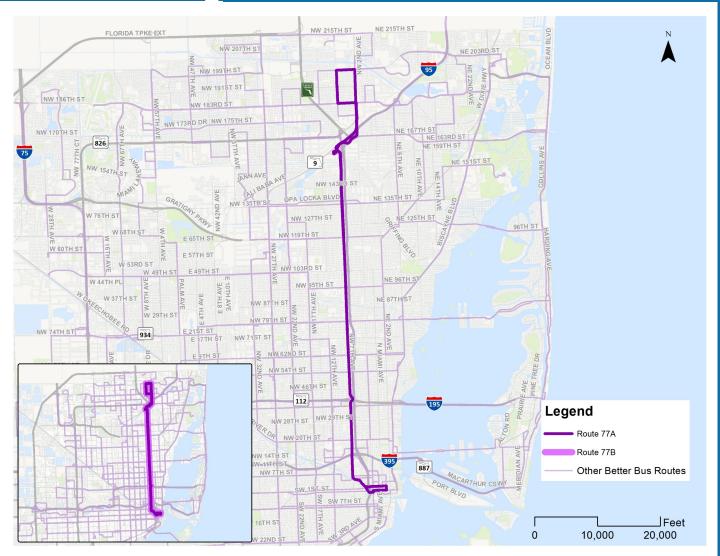
#### <u>Better Bus Route 77A – Norwood-</u> Downtown via NW 7 Ave

Key Destinations: NW 199 St/NW 7 Ave, Government Center Metrorail and Metromover station, Golden Glades Terminal and Park & Ride, Edmonson Transit Village Metrobus terminal and Park & Ride and Culmer Metrorail station.

	Weekdays	Weekends
Peak Frequency	20	30 Sat 40 Sun
Off Peak Frequency	30	
Span of Service	4:00 AM to 12:00 AM	5:00 AM to 12:00 AM Sat 6:00 AM to 8:00 PM Sun

Note:

Frequency increased to offset discontinuation of route 277.

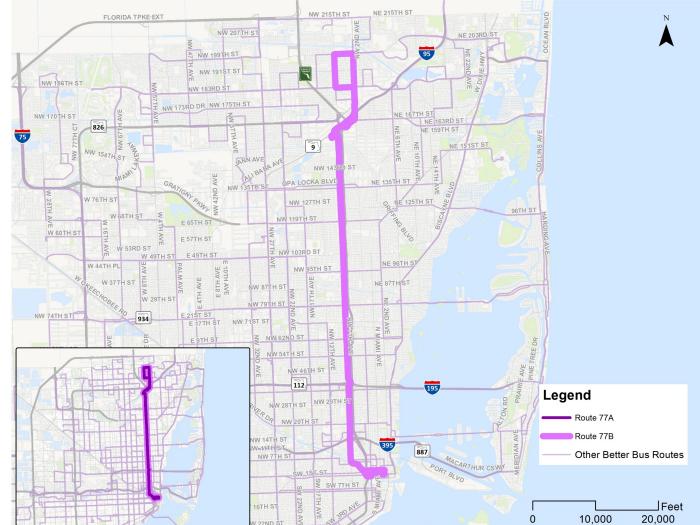


#### <u>Better Bus Route 77B – Norwood-</u> Downtown via NW 7 Ave

Key Destinations: NW 199 St/NW 7 Ave, Government Center Metrorail and Metromover station, Golden Glades Terminal and Park & Ride, Edmonson Transit Village Metrobus terminal and Park & Ride and Culmer Metrorail station.

	Weekdays	Weekends
Peak Frequency	20	30 Sat 40 Sun
Off Peak Frequency	30	
Span of Service	24 hours	24 hours

Note: Frequency increased to offset discontinuation of route 277.

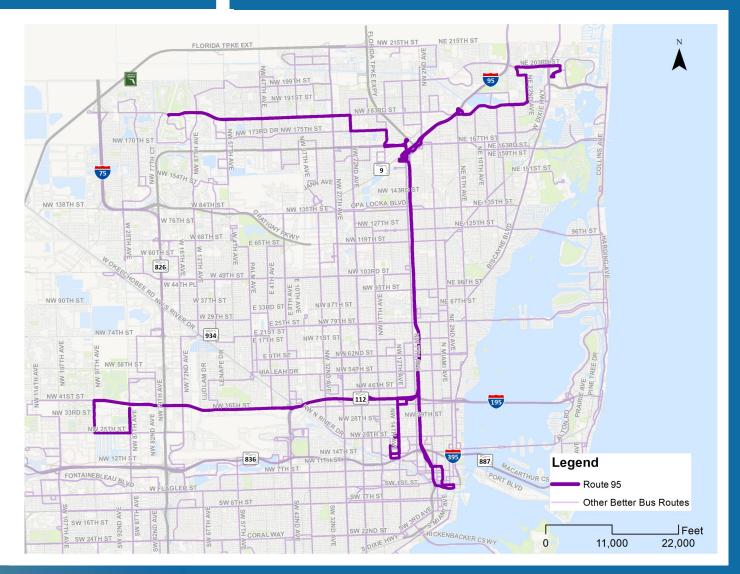


# <u>Better Bus Route Peak 95 – I-95 Golden</u> <u>Glades Express</u>

Key Destinations: Golden Glades Park & Ride Lot, Civic Center, Veterans Hospital, Jackson Memorial Hospital, Norwood, Earlington Heights Metrorail station, Downtown Miami, Brickell.

	Weekdays	Weekends
Peak Frequency	5/30	
Off Peak Frequency	No service	
Span of Service	5:30 AM to 9:30 AM; 2:30 PM to 6:15 PM	No service

Note: No change from existing Route 95.

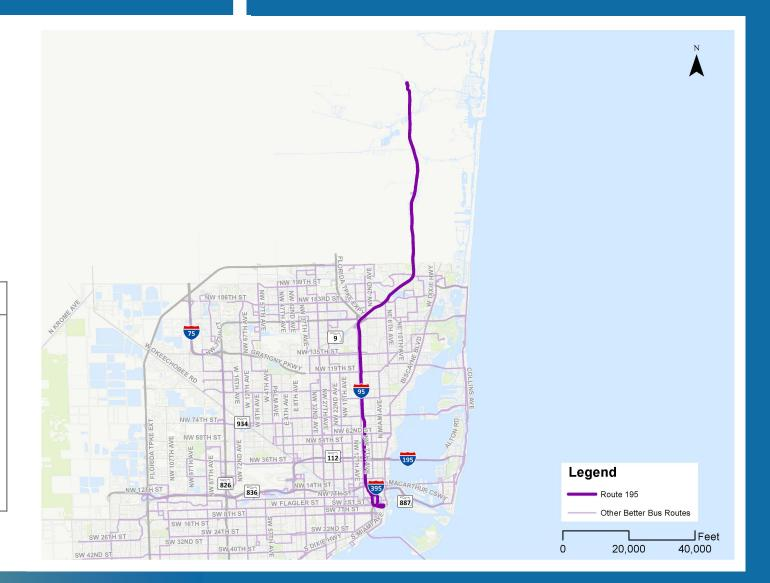


# <u>Better Bus Route Peak 195 – Dade-</u> <u>Broward Express (Broward Blvd)</u>

Key Destinations: Broward Blvd Tri-Rail station, Government Center Metrorail and Metromover stations, Historic Overtown / Lyric Theatre Metrorail station, Wilkie D. Ferguson, Jr Metromover Station, and Miami Central Brightline station.

0	Weekdays	Weekends
Peak Frequency	15	
Off Peak Frequency	No service	
	5:45 AM to	No service
Span of	8:45 AM;	
Service	3:45 PM to	
	6:00 PM	

Note: No change from existing Route 195.

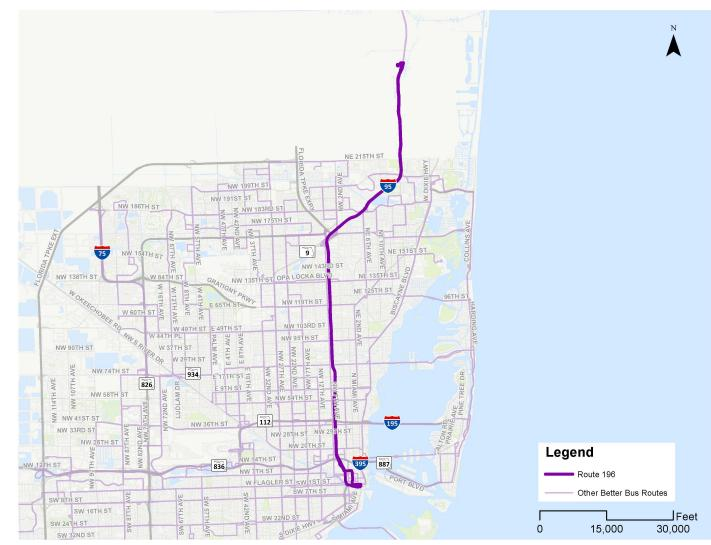


# <u>Better Bus Route Peak 196 – Dade-</u> <u>Broward Express (Sheridan St)</u>

Key Destinations: Sheridan St Tri-Rail station, Government Center Metrorail and Metromover stations, Historic Overtown / Lyric Theatre Metrorail station, Wilkie D. Ferguson, Jr Metromover Station, and Miami Central Brightline station.

	Weekdays	Weekends
Peak Frequency	15	
Off Peak Frequency	No service	
Span of Service	5:45 AM to 8:45 AM, 3:35 PM to 6:05 PM	No service
Note:		

No change from existing Route 196.

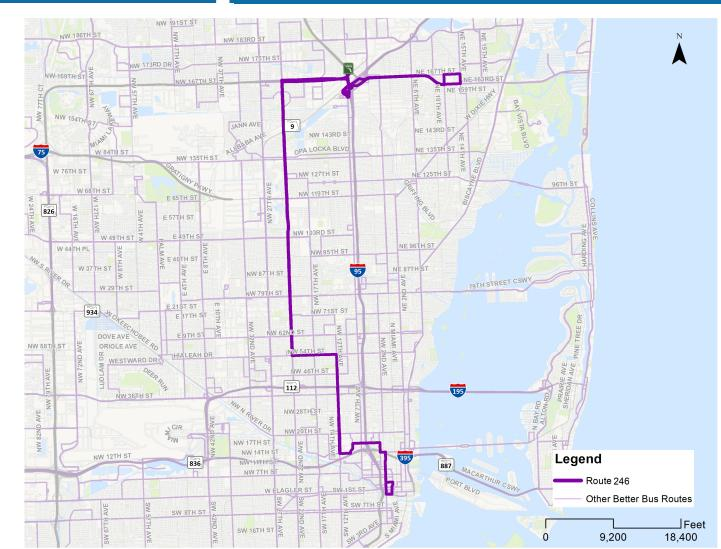


#### **Better Bus Route 246 OWL**

Key Destinations: NE 167 St Terminal, Downtown Miami, Golden Glades Terminal, Allapttah, Santa Clara, Civic Center, Government Center Metrorail and Metromover stations, Downtown Metrobus terminal.

	Weekdays	Weekends
Peak Frequency	No Service	60 Sat 60 Sun
Off Peak Frequency	60	
Span of Service	12:00 AM to 4:10 AM	12:00 AM to 4:10 AM

Note: No change from existing Route 246.

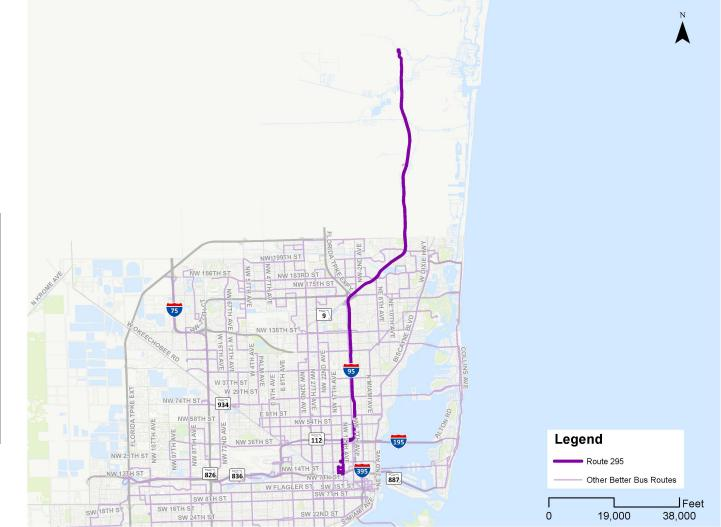


# Better Bus Route Peak 295 – I-95 Ft Laud-Civic Center Express

Key Destinations: Broward Blvd Tri-Rail station, Health District in Miami, Civic Center Metrorail station and Santa Clara Metrorail station.

	Weekdays	Weekends
Peak Frequency	30	No service
Off Peak Frequency	No service	
Span of Service	5:30 AM to 9:00 AM, 4:00 PM to 8:00 PM	

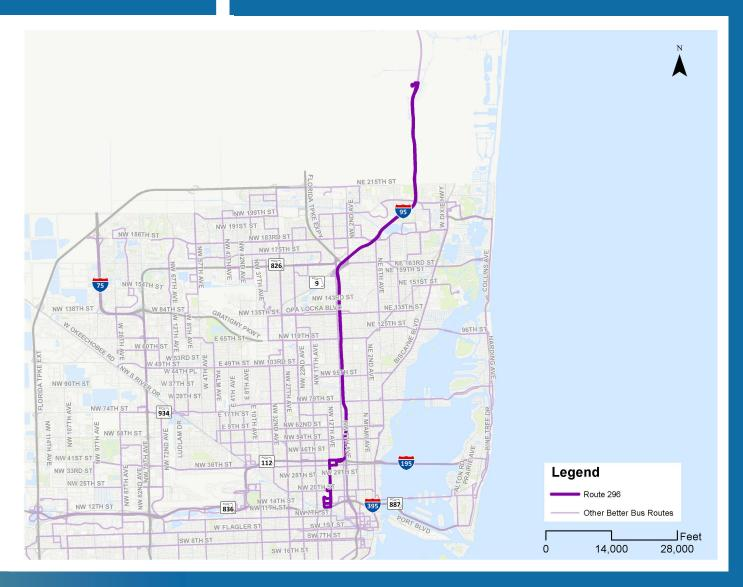
Note: No change from existing Route 295.



### <u>Better Bus Route Peak 296 – I-95</u> <u>Sheridan-Civic Center Express</u>

Key Destinations: Sheridan St Tri-Rail station, Health District in Miami, Civic Center Metrorail station, Santa Clara Metrorail station.

	Weekdays	Weekends
Peak Frequency	30	No service
Off Peak Frequency	No service	
Span of Service	5:20 AM to 8:50 AM, 3:10 PM to 8:10 PM	

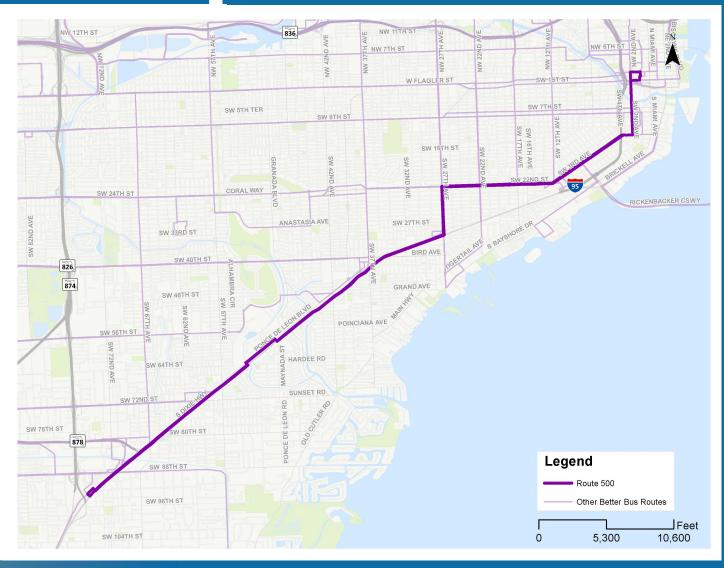


Note: No change from existing Route 296.

#### **Better Bus Route 500 OWL**

Key Destinations: Government Center Metrorail station, Dadeland South Metrorail station, all Metrorail stations between Government Center and Dadeland South.

	Weekdays	Weekends
Peak Frequency	No service	60 Sat
Off Peak Frequency	60	60 Sun
Span of Service	12:30 AM to 5:00 AM	12:30 AM to 5:00 AM



Note: No change from existing Route 500.

# <u>Better Bus Route 836 – Express to</u> <u>Downtown Miami</u>

Key Destinations: Dolphin Station Park and Ride Lot, Downtown Miami, Historic Overtown/Lyric Theatre Metrorail station, Brightline MiamiCentral station, Wilkie D. Ferguson Jr. Metromover station, Government Center Metrorail and Metromover station, Downtown Metrobus Terminal.

		Weekdays	Weekends
	Peak Frequency	10	No service
	Off Peak Frequency	30	
	Span of Servie	6:00 AM to 7:00 PM	No service

Note: No change from existing Route 836.

